

#### MAY 2023

May 5-6 - Sierra Timberfest Logging Show & Parade. Sierra Timberfest logging show is an American Lumberjack Association sanctioned event. Call: Wesley Palmer 530-209-8765 or Terry 530-993-0247 www. sierratimberfest.com

May 6 - Spring Craft Faire. Celebrate talented local artists at the Sierra Valley Grange in Vinton.

#### May 13 - Cancer Awareness Walk.

Registration at 8:30am. Walks begin at 9am at Downieville School Gym. Lunch, raffle and educational information included. Contact Downieville School 289-3473

May 13 - Indian Taco Feed. Join us at the Sierra Valley Grange Hall for this fundraiser event. May 20 - Downieville Clean Up Day. Gold

Rush Park. 8am-Noon

May 20 – Kentucky Mine Clean-up Day. Kentucky Mine & Museum, 9am

May 26-27 – Downieville High School Drama, The Great Gatsby, Both performances each day at 6pm, Yuba Theatre, Downieville, Tickets \$10 available from Downieville High School, 289-3473

May 26-29 – All-Around Town Yard Sale. Sierra City. Contact the Chamber for more info.

#### **JUNE 2023**

#### June 3 - Lost & Found Gravel Festival.

Portola. Live music, libations, dancing, food and some of the most beautiful gravel roads in the west. Choose between three epically grand routes: 35, 60 or 100 miles with elevation gains between 4,000 and 8,000 feet. www.lostandfoundbikeride.com

#### June 3 – Bouquets to Art Exhibition,

Camptonville Community Center, Camptonville, 9am to Noon. Contact Sierra County Arts Council for further information, 289-9822, www. sierracountyartscouncil.org

June 9 - Loyalton High School Graduation. Loyalton.

June (TBD) - Downieville High School Graduation. Downieville.

#### June 10 - Recycled Relics Car Show,

sponsored by: East Sierra Valley Chamber of Commerce, Downtown Loyalton, CA. \$25 entry fee. Vehicle entry, Terry 530-993-0247. Crafters/Vendor Info: Barbara 530-993-4387 or Kayte 530-251-3546. info@eastsierravalleychamber.com - www. eastsierravalleychamber.com

June 11 - Summerfest at the Mine. Kentucky Mine Historic Park & Museum, Noon to 4pm. Free to the public. Entertainment, mine tours, ice cream sundaes. Fun for the whole Family. For further information contact (530) 862-1310 or (530) 277-6408. www.sierracountyhistory.org or museum@sierracountyhistory.org.

June 17 - Movie Night at the Yuba Theatre: Back to the Future III. \$7 suggested donation. 7:00 pm. Downieville. Contact 289-9822 or www.sierracountyartscouncil.org for info

#### June 18 - Father's Day Fishing Derby.

Downieville. A family day experience! Fish the Yuba and Downie Rivers! Registration starts at 7:30am at Sierra Hardware Store, Downieville. Open to kids ages 14 and younger. Bring your own gear. Fish must be measured and weighed by noon at Sierra Hardware Store. Prizes awarded at 1pm. First place - \$75; Second place - \$50; Third place - \$25; and lots of give-a-ways! Join the fun. Contact Mike Galan at 530-289-3595

June 24 - Music At The Mine. Kentucky Mine Amphitheater, Broken Compass with 86 Proof Trio. Gates open at 6pm. Show starts at 7pm. Contact Chris Stockdale for information (530) 277-6408.

#### JULY 2023

July 1 – Downieville Volunteer Fire Dept. Street Dance, Fireman's Muster & BBQ, Main St., Downieville, Starting at Noon.

July 4 - Downieville 4th of July Parade & Street Races, and Tug-of-War. Noon. Watch it coming and going up and down Main Street. All parade entries are welcome! Enter your kids, dogs, families, cars. It's exciting for all ages! Be creative. The ultimate small town parade ends with the infamous "Downieville Fireless Fireworks"! All ages welcome from one to one hundred. Pull up a curb and watch the fun. Family fun in a traditional small town celebration style. Contact Mindy Strine at (530) 955-5710 for info regarding festivities over the holiday weekend and parade entries.

July 4 - Loyalton 4th of July Parade and **BBQ.** The parade starts on Main Street in Downtown Loyalton at 9am. Contact Terry (530) 993-0247 to participate in the parade.

July 4 - Downieville Lions Club will have a hamburger/polish dog booth. 10am-2pm in the parking lot of Sierra Hardware, Main Street, *Downieville*. Come and enjoy the delicious food, and help the many community activities the Lions Club supports. For additional information, contact 289-3595.

July 4 - Country Market Bazaar Meet & Greet & July 4th Parade. Loyalton, CA. Hwy 49 & 2nd St. Crafter/Vendor at chamber kiosk. Info: 530-251-3546

July 4 - Free Community Concert in the Meadow. Sierra Pines Resort, Sierra City. 5-9 PM. Contact Sierra Pines Resort at (530) 862-1151 for more info.

July 8 - Music At The Mine. Kentucky Mine Amphitheater. Mumbo Gumbo. Gates open at 6pm. Show starts at 7pm. Contact Chris Stockdale for information (530) 277-6408

July 13-16 - Downieville Classic Bike Race. **25th Anniversary!** Race or ride the epic 26.5 mile cross country to the Sierra Crest and back to town, or take in a double dose with 15 miles of the Downieville Downhill in the All Mountain World Championships. Or just come to enjoy the bike festival for the weekend. Either way, you win. www downievilleclassic.com.

July 14 - Movie Night at the Yuba Theatre:

Shanghai Noon. \$7 suggested donation. 7:00 pm. Downieville. Contact 289-9822 or www. sierracountyartscouncil.org for info.

July 14-30 - California State Fair. Cal Expo Sacramento

July 15 - Forest City Quilt Show. Forest City

Dance Hall. 10 AM - 5 PM.

July 21 - Movie Night at the Yuba Theatre: Silverado. \$7 suggested donation. 7:00 pm. Downieville. Contact 289-9822 or www. sierracountyartscouncil.org for info.

July 22 - Music at the Mine. Kentucky Mine Amphitheater. Boot Juice. Gates open at 6pm. Show starts at 7pm. Contact Chris Stockdale for information (530) 277-6408

July 22 – Downieville Mountain Brewfest. All along Main Street in Downieville. Some of the finest craft beers available in northern California and a variety of food vendors. 2pm-6pm. Check www.downievillebrewfest.com or the Facebook Event Page for Downieville Mountain Brewfest. For further information email to downievillebrew@gmail.com

Jul 27-30 - Plumas Sierra County Fair. Fun & games! A good old-fashioned county fair. Plumas Sierra County Fairgrounds. Quincy. 283-6272 for info

July 28-29 - Agony Ride. Sierra Valley. The Agony is a 24-hour bike-a-thon to raise funds for Christian Encounter Ranch. www.agonyride.org for more info.

#### AUGUST 2023

August 4 - Movie Night at the Yuba Theatre: The Good, The Bad, and The Ugly. \$7 suggested donation. 7:30 pm. Downieville. Contact 289-9822 or www.sierracountyartscouncil.org for info

August 6 - Country Crafts Bazaar, Meet & Greet: Hwy 49 & 89 Sierraville, CA. Crafter/ Vendor Info: 530-251-3546

August 11 - Downieville Gold Rush Days. *Downieville*. Time TBD. An event that supports local gold prospectors and miners. All event profits donated to local non-profit organizations.

August 11 - Movie Night at the Yuba Theatre: Treasure of Sierra Madre. \$7 suggested donation. 7:30 pm. Downieville. Contact 289-9822 or www. sierracountyartscouncil.org for info.

August 12 – Music At The Mine. Kentucky Mine Amphitheater. Island of Black and White. Gates open at 6pm. Show starts at 7pm. Contact Chris Stockdale for information (530) 277-6408

August 18-20 - Downieville Epic – Trailwork, BBQ, camping, adventure. Contact 289-3010 for more information

August 19 - Movie Night at the Yuba Theatre: Grease Sing-A-Long. \$7 suggested donation. 7:30 pm. Downieville. Contact 289-9822 or

www.sierracountyartscouncil.org for info.

August 25-27 - E.C.V. Convention & Annual Meeting. Downieville, Main Street. www. downie1849.com.

FROM TOP LEFT TO BOTTOM RIGHT: Mary Davey 'Sulpher Butterfly' • Mel Montanez 'Fly Fishing' • Joey Galloway 'Lake Sardine Panorama' • Unknown 'Sierra City Big Springs' • Unknown 'The Yuba Theatre' • Mary Davey 'Lakes Basin Reflection' • Darby Hayes 'Sierra Buttes from Sierra City' • Joey Galloway 'Packer Sunset' • Cindy Haubl 'Mountain Biker' • Mary Davey 'River Fall' • Mary Davey 'Kayaker Loves Falls'

#### SEPTEMBER 2023

September 1 - Movie Night at the Yuba Theatre: True Grit. \$7 suggested donation. 7:30 pm. Downieville. Contact 289-9822 or www.sierracountyartscouncil.org for info.

September 3 – Home Grown Talent. Open Mic. Come share your talent on

the stage of the Historic Yuba Theatre, Downieville, 7pm. Contact 289-9822 or www. sierracountyartscouncil.org for info.

September 3 - Country Crafts Bazaar, Meet & Greet: Hwy 49 & 89 Sierraville, CA. Crafter/ Vendor Info: 530-251-3546

#### September 9 – Annual Calpine Marketplace.

10am to 4pm. Calpine Community Park, 131 County Road, Calpine. Professional vendors, classic car & truck show, BBQ, all day raffle, bake sale, kids' corner with prizes, dunk tank & live music. 530-616-0630

September 15 - Big City Rod Run Meet and

Greet Community Event. Sierra City Park across from the Country Store. 4pm to 8pm. For more info: 530-862-1170 or jim@buttesresort. com

September 16 - Big City Rod Run Car Show.

Main St/Hwy 49 Downtown Sierra City. 10am to 4pm: \$30 entry fee. For more info: 530-862-1170 or jim@buttesresort.com

#### September 23 – Sierra Valley Art &

Ag Trail. 10am to 4pm. Contact Sierra County Arts Council at 289-9822 or info@ sierracountyartscouncil.org. Final details should be available at www.sierravalleyartagtrail.org as the date of the event comes closer.

September 24 - Sierra County Historical Society Annual Meeting & Picnic. Kentucky Mine, Sierra City. Time TBD. 862-1310 for info.

September 30 - Wine in the Woods. Sorroco's, Sierra City. 3-6 PM. Contact Cindy Haubl at 862-1151 for more information.

#### OCTOBER 2023

October 1– Country Crafts Bazaar, Meet & Greet: Hwy 49 & 89 Sierraville, CA. Crafter/ Vendor Info: 530-251-3546

October 7 - Swinging for the Schools **Golf Tourney.** Plumas Pines Golf Resort, Graeagle. Starts at 10:30 AM. Contact www. SierraSchoolsFoundation.org

October 7 - Sierra City Oktoberfest Street Faire: Main St/Hwy 49 Downtown Sierra City. Crafter/Vendor Info: For more info: 530-862-1170 or jim@buttesresort.com

October 14 & 15 - A Walk in the Woods - Exhibition and Art Show. North Yuba Hall, Downieville. Contact www. sierracountyartscouncil.org for info.

October 15 - Forest City Annual Applefest and General Meeting, 12 PM - 4 PM meeting. Call Cheryl Durrett at 287-3133 for more info.

October 20 & 21 - Sierra Turnpike Players Production. A play featuring local talent. Fun for everyone! Yuba Theatre. Downieville. 7:00 pm. 289-9822 or www.sierracountyartscouncil. org for info.

October 27 – Downieville School Halloween Carnival. Downieville School, Downieville. 6pm.

#### October 27 & 28 – Downieville Halloween

information

530-251-3546

**History Tour.** Tin Cup Diggins / Yuba Theater. Downieville. 6pm. Contact Sierra County Chamber of Commerce info@ sierracountychamber.com for additional

October 29 - Halloween Harvest Festival & Pumpkin Carving Meet & Greet. 9 till? Hwy 49 & 2nd St. Downtown Loyalton, CA. Costume contest, kids of all ages welcome Call: Bonnie Jessee 530-412-3984 or Kayte

NOVEMBER 2023

Board Meeting. 11 AM. The Yuba Theater, Downieville & on Zoom.

Gathering at Noon with lunch afterwards. Bell Tower. Downieville.

November 11 - Mountain Harvest Fair. Sierra City Community Hall. Contact the chamber for more info & check for details online as event nears

November 12 - Craft and Home Faire. Sierra Valley Grange Hall, Vinton. 9am. Check the Sierra Valley Grange Hall website at www.sierravalleygrange.org for additional information

November 18 - Friendsgiving. Sierra City, Community Hall. 5:00 PM. Contact Rebecca Mooers at (530) 277-6885 for more information.

November 23 - Miss Jody's Thanksgiving Dinner. A holiday dining event at the Downieville Community Hall for all locals, visitors and families. Sponsored by the Downieville Lions Club, the United Methodist and the Assembly of God Churches. All donations and contributions benefit the Westerr Sierra Food Bank, Dinner served from 1pm-4pm. Donations of turkeys, hams, desserts and money are needed and can be given or ordered at the Downieville Grocery Store and the Sierra *City* Country Store. Volunteers are needed to help set up, cook turkeys, desserts and all the trimmings and serve on Thanksgiving Day. Contact Suzanne Smith 530-289-3213

November 23 - Turkey Trot. Loyalton City Park. 1 or 2 mile fun run/walk. 9am. Contact Amy Filippini, 993-4182

DECEMBER 2023

December 1 - Downieville Tree Lighting. Downieville Park. Time TBD.

**December 2 - Downieville School Holiday** Show & Baked Goods Auction. 5pm. Yuba Theater. Downieville. 289-3473

December 2 - Holiday on Main Street **Craft Show.** Come celebrate holiday magic in *Downieville*. 10am-2pm. Take a free ride with Santa Claus in a historic fire engine. Free stockings for the little ones. Listen to Christmas music as you shop the vendors in the warmth of the Downieville Community Hall. Enjoy good food, unique shops and the enchanting historic Main Street decorated with holiday lights. Sponsored by the Downieville Fire Auxiliary.

December 16 - Kids Holiday Party. Community Hall, Sierra City, Time TBD. Contact Rebecca Mooers at (530) 277-6885 for more information.

**COVER PICTURE CREDITS - THANK YOU CONTRIBUTORS** 

ALEND

AR

<

ENTS

We advise you to contact the or event in Sierra County in 2023-24. visit

. You

info@sierracountychambe for the most updated info

November 4 - Sierra County Arts Council

November 11 - Veterans Day Ceremony.

#### JANUARY 2024

January 20 - Annual Sierra City Crab Feed. Sierra City Community Hall. 5:00 PM.

#### FEBRUARY 2024

Check the Sierra County Chamber of Commerce website: www.sierracountychamber.com for events happening this month.

#### **MARCH 2024**

March 2 - The Great Yuba Pass Chili Cook Off. At the Yuba Pass Snow Park. Rain, Snow or Shine. Contact 289-3262 for information

March 16 - Corned Beef & Cabbage Dinner. 6pm. Sierra City Community Hall. www. sierracountychamber.com or contact Chris and Karen Campbell at 862-1632 for additional information

March 30 - Downieville Annual Easter Egg Hunt. School Yard, Downieville. 12:00 PM.

#### APRIL 2024

First Weekend in April - Banff Mountain Film Festival World Tour. Yuba Theater. Enjoy thrilling mountain adventure and world culture from across the globe in the Historic Yuba Theatre. Downieville. 289-9822 or www. sierracountyartscouncil.org for info

#### MAY 2024

May 11 - Cancer Awareness Walk. Registration at 8:30am. Walks begin at 9am at Downieville School Gym. Lunch, raffle and educational information included. Contact Downieville School 289-3473

May 18 – Kentucky Mine Pre-Season Clean-Up Day. Kentucky Mine & Museum, Sierra City. Starts at 9am

May 24-25 – Downieville High School Drama **Performance.** Both performances each day at 6pm, Yuba Theatre, Downieville, Tickets \$10 available from Downieville High School, 289-3473

May 25-27 – All-Around Town Yard Sale. Sierra City. Contact the Chamber for more info.

#### CONTENTS

Calendar of EventsInside cover & Page 1
Welcome to Sierra County2
49 Things to do in Sierra County
Sierra County Est. 1852 4
Sierra County Churches5
Pliocene Ridge6
River Canyon7
Sierra Buttes
Lakes Basin Recreation Area
Sierra Valley10
What To Do in Sierra County 11–21
Sierra County Map22-23
What To Do in Sierra County24-25
Dine & Drink26
Shopping & Activities
Lodging 30-31
Services
Health & Medical34-35
Local Businesses & Event Ads
Lodging Matrix
Trails MatrixInside Cover

#### **MILEAGE CHART**

Reno to Loyalton (Hwy 395, Hwy 70, Hwy 49)	42 miles
Reno to Sierraville (Hwy I-80, Hwy 89)	60 miles
Reno to Sierra City (Hwy 395, Hwy 70, Hwy 49)	79 miles
Sacramento to Downieville (I-80, Hwy 49)	99 miles
Sacramento to Sierra City (I-80, Hwy 49)	107 miles
Nevada City to Downieville (Hwy 49)	44 miles
Nevada City to Sierra City (Hwy 49)	56 miles
Loyalton to Downieville (Hwy 49)	49 miles
Truckee to Sierraville (Hwy 89)	30 miles
Truckee to Sierra City (Hwy 89, Hwy 49)	49 miles
Downieville to Sierra City (Hwy 49)	12 miles
Quincy to Calpine (Hwy 70, Hwy 89)	49 miles
San Francisco to Sierra City (I-80, Hwy 49)	202 miles

From Truckee: Hwy 89 N to Hwy 49 S

From the Bay Area: I-80 E to Auburn then Hwy 49 N through Grass Valley.

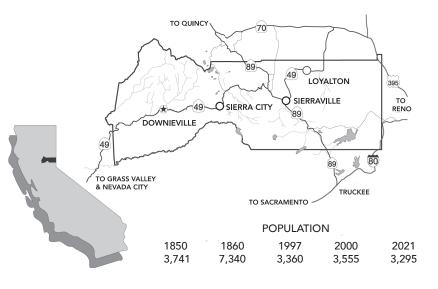
If you want to travel on unpaved roads while exploring Sierra County, it is recommended that you drive a high clearance 4WD vehicle.

Highways 49 & 89 are usually open all year even when interstates are closed due to snow conditions. Call Caltra at 1-800-427-7623 for current road conditions or check online at: www.dot.ca.gov/cgi-bin/roads.cgi

Produced by the Sierra County Chamber of Commerce www.sierracountychamber.com

Design & Production by Yuba Creative Printing by TIP Printing & Graphics, Truckee, CA.

A BIG thank you to the local photographers who have so graciously donated their work. Many sell their prints if contacted and several are locally available in galleries and shops, hint hint.



# WELCOME TO SIERRA COUNTY

Sierra County is located in the heart of the northern section of the Sierra Nevada. It remains today much as it was 150 years ago when the goldseeking argonauts worked the rivers and mountains in search of their fortune in gold. The rivers run free and the forests and meadows wrap their beauty around mountains that defy contemporary development. It's beautiful in all seasons.

Sierra County provides recreation yearround, and the scenery that sparkles with each new season. For all its wilderness and pristine beauty, Sierra County is easily accessible throughout the year. All major highways in the county are maintained and plowed during snowfall. Fishing, hiking and camping are available



www.SierraCountyChamber.com, call 800-200-4949, or email info@sierracountychamber.com!

for all levels of interest and ability. Much of Sierra County is located within the Tahoe National Forest and residents and visitors alike benefit from the campgrounds, picnic areas, incredible nature experiences, and historic sites.

Bring your camera! Each season has its own character of beauty that can be captured in photographs. Spring melts the tapestry of a winter blanket, then gracefully captures the fields and

rock crevices with a rainbow of color. Golds, reds, and yellows of fall adorn the alpine forests, river canyons, valleys, and mountain peaks. These beautiful mountain highways wander through some of the finest winter recreation sites in California.

Here shopping and dining is enjoyed in historic setting. Amenities range from campgrounds to lodging in comfortable historic buildings with modern conveniences, all surrounded by the rugged beauty of mountain forests, lakes, and rivers.

Sierra County is rich with beauty, natural resources and friendly people, but it has even more to offer. The Washoe and Maidu Indians, early gold miners,

loggers ,and ranchers left us with a priceless possession—a window to the past. Historic buildings provide a rare and unique look into American history as it spans time and into the present. When you visit, be prepared to take a step back, feel the adventure, sense the struggle, and experience the excitement of gold fever. Imagine the human spirit as it worked its way through this rugged country by foot or on horseback. You can almost hear the sound of creaking wheels

Let others in on the secret—it's all here in the playground of the Sierra.

and braying mules. Stop, listen, look.

No gasoline is available in Downieville or Sierra City. Gasoline is available along Highway 49 in Camptonville during business hours. Gasoline is available at Bassetts Station (5 miles from Sierra City) during regular business hours. Over the Yuba Pass on Highway 49, gasoline is available 24/7 at Sierraville Service Station & Country Store, 126 Lincoln St./Highway 49 in Sierraville and at White's Sierra Station, 508 Main St./Highway 49, Loyalton.

DO NOT RELY ON GPS or online map directions when traveling in Sierra County. Refer to the map in the center of this publication.

# 49 THINGS TO DO

# **ALONG HWY 49 IN SIERRA COUNTY**

## Sierra County is full of surprises, delights and fun adventures...

Keep an eye out for the number in a circle, sprinkled throughout this Visitors Guide, for tips, ideas, and suggestions for things to do or see. Remember these are only 49 wonderful things to do in Sierra County. To see more adventures, visit www.sierracountychamber.com or eastsierravalleychamber.com.

The rugged Sierra Nevada is paramount in the mountains and canyons of Sierra County. The rivers, lakes, and forests combined provide recreational opportunities and scenic beauty all year long. To help you explore all that Sierra County has to offer, we have divided this visitors guide into sections representing five distinct regions or areas:

The **Pliocene Ridge** runs west-east along the southern end If you continue on Hwy 49 over the Yuba Pass, at 6,702 of the county, straddling a ridge where Henness Pass Road ft., you drop into the majestic Sierra Valley. Situated at runs at an elevation around 5,000 ft. approximately 5,000 ft. this is one of the largest sub-alpine valleys in the U.S., famous for its history of ranching and amazing wetlands—a stop over for thousands of migratory The **River Canvon** is the western middle part of the county, the area from where Highway 49 crosses the birds each season.

North Yuba River and starts running parallel to the river past Goodyears Bar and through Downieville all at around 2,000–3,000 ft.

As the highway climbs in elevation up the North Yuba River Canyon, you come into the **Sierra Buttes** area, where Loganville and Sierra City sit at the foot of the Buttes at about 4,200 ft. The Buttes themselves are almost 8,600 ft.

At Bassetts, Highway 49 meets the Gold Lake Highway which meanders around the north-east side of the Sierra Buttes, taking visitors to the Lakes Basin recreation area, where over 45 alpine lakes provide year-round recreation and scenic beauty.

### RAISE YOUR GLASS ....

and toast the many hearty souls that came before us. As vou enter one of the old Gold Rush-Era saloons that found their home along Hwy 49, you will step back to a time of "free for all" feverish migration, where the merchants were the ones who made their fortune.



HIKE TO A WATERFALL... There are many waterfalls to be found throughout the county, but one in particular is an especially easy hike: Loves Falls, just east of Sierra City. As you head out of town going east, watch for a brown Pacific Crest Trail sign on your right. A bit further and you will see a large area to pull over and park on the right-hand side. To your right you will see two large trees with a chain running between them. Beyond the chain you will find a trail to the left, follow it along the ridge down to the bridge. The bridge over the falls are a part of the Pacific Crest Trail. The pool below the falls is a great swimming hole later in the summer.

MORE INFO- worldwaterfalldatabase.com

#### Welcome to the best kept secret of the Sierra Nevada!



TAKE A STROLL...

Through one of Sierra County's historic towns that you'll find along Historic Route Hwy 49. The best way to experience California's Gold Rush history is to explore our wonderful towns and rural areas. Also look on the map for old ghost towns, though beware, many are accessible only with a 4WD vehicle and reading a paper map. GPS doesn't work well around here: neither do cellphones.



Cycle past the many ranches in Sierra County and enjoy the views! Check out the trail guide on the inside back cover for 18 scenic and bike-friendly rides in Sierra County.



# SIERRA COUNTY: EST. 1852

Sierra County is divided by the Pacific crest at the midpoint, with the western side of the county made up of steep canyons and forested ridges. The county was home to both Maidu and Washoe Indians, but its modern history is tied to the California gold rush. The discovery of gold, and subsequent gold rush, resulted in some 16,000 miners settling within the county between 1848 and 1860.

Dozens of communities with colorful names such as Brandy City, Poker Flat, Poverty Hill and Whiskey Diggins, were settled and, thrived for a period. The population increased rapidly, and the county doubled in people in just 10 years. As the gold rush waned, Sierra County's population slowly diminished to its present number of a little over 3,000.

The most visible relic of the history of those years is the Sheriff's Gallows from 1885 that remain standing adjacent to the County courthouse today. Built for the specific execution of a young murderer, James O'Neill, the structure was used only once.

The eastern side of the Pacific crest also has deep canyons and timberland, and, in addition, opens out to the great Sierra Valley, one of the largest sub-alpine valleys in the Sierra Nevada range.

During the gold rush, communities on the eastern side of the county developed to provide commodities to the growing gold camps, with agriculture as their base. A number of century-old ranches still continue the tradition of cattle ranching in the Sierra Valley.

Loyalton, the county's only incorporated city, today has about a thousand residents.

TAKE A LOOK BACK AT OUR PAST... as you stroll through our historic cemeteries in Sierra County. People came from all over the world to be a part of the California Dream. Please be respectful during your visit.



and explore the display of historical locations and bjects from our Gold Rush period. Visit the Kentucky Mine and Museum in Sierra City, Downieville Museum, Goodyears Bar Museum, Underground Gold Miners Museum in Alleghany or The Milton Gottardi Loyalton Museum and Historical park in Loyalton.

www.undergroundgold.com www.sierracountygold.com/History MORE www.sierracountyhistory.org www.cityofloyalton.com/loyaltonmuseum.com



# SIERRA COUNTY CHURCHES

#### DOWNIEVILLE

ASSEMBLY OF GOD CHURCH 114 Main Street, Suite 1 289-3125 Meets at Downieville School Gym Sunday, 10am Services

**IMMACULATE CONCEPTION CATHOLIC** CHURCH 110 Sunnyside Drive 289-3102 Sunday, 11:30 am Services

#### SIERRA CITY

CATHOLIC CHURCH See Listing for Immaculate Conception Catholic Church for information

SIERRA CITY METHODIST CHURCH 115 Butte Street 289-3140 Sunday, 9:30 am Services

### LOYALTON

803 Main Street

DAY SAINTS 61600 Highway 49

614-4th Street 832-5006 Sunday, 10:30 am Services

601 Lewis Street 993-4411 Sunday, 10:30 am Services

#### SIERRAVILLE

SIERRAVILLE COMMUNITY CHURCH 424 S. Lincoln Street 994-3708 for information and service times

# SIERRA COUNTY VISITOR CENTERS

#### DOWNIEVILLE

GOLD RUSH PARK

Contact email: info@ sierracountychamber.com or website: sierracountychamber.com for further information

#### SIERRA CITY

#### **BUTTE STREET - OFF OF HIGHWAY 49 MAIN STREET**

Contact email: info@ sierracountychamber.com or website: sierracountychamber.com for further information

#### LOYALTON

CHAMBER KIOSK IS LOCATED AT THE CORNER OF HIGHWAY 49 AND **2ND STREET** Contact email: info@

eastsierravalleychamber.com or website: eastsierravalleychamber.com for further information

#### SIERRAVILLE

#### KIOSK IS LOCATED AT THE CORNER OF HWYS 49 AND 89

Contact email: info@ eastsierravalleychamber.com or website: eastsierravalleychamber.com for further information

#### ASSEMBLY OF GOD CHURCH

993-0709 for information and service times

### CHURCH OF JESUS CHRIST OF LATTER

993-4366 for information and service times

### HOLY ROSARY CATHOLIC CHURCH

# LOYALTON COMMUNITY CHURCH









The Middle Yuba River forms the south-western border of Sierra County. This remote stretch of river winds through several box canyons and is rich in mining history. The Pliocene Ridge Road off Highway 49 near Camptonville takes you up the Pliocene Ridge above this river, where the towns of Pike, Alleghany and Forest City are nestled in the forest along the crest.

#### HISTORY

The Maidu and Washoe Indians are the first known residents of the Sierra Nevada. Their permanent homes were in the foothills where the snow wasn't too deep during the winter. But, in the spring they moved up high into the Sierra to gather roots and berries, hunt and fish throughout the summer. As the Europeans began exploring the area and discovered gold, emigration from around the world brought a new cultural era to the region. Mining camps and towns sprang up in Sierra County with each gold discovery. Many of these towns have since disappeared and been reclaimed by the forest, but some still exist today. On the Pliocene Ridge, Alleghany and Forest City remain as windows to our past.

Alleghany developed into a town from the consolidation of several mining locations of the early 1850s. There were hydraulic mining operations here



### HOW ABOUT SOME APPLE PIE ....

The Annual Apple Harvest Celebration will be held in October, at the Forest City Dance Hall. Featuring our regionally famous apple dessert contest in 3 categories, with live music, stamp mill firing, and BBQ lunch available for purchase. There will also be historic tours of the National Register Townsite and Museum.



# IF YOU'RE FEELING LUCKY ....

How about a real world outdoor treasure hunt game using GPS-enabled devices. You navigate to a given set of GPS coordinates and then attempt to find the geocache (container) hidden at that location. Happy hunting!

MORE INFO: www.geocaching.com



as well as drift tunnels that cut into the mountain's ancient river beds. The stillworking Original Sixteen to One gold mine is located in Alleghany.

Forest City was established in 1852 and within two years had a population of over 1,000. The exceedingly rich and easily accessible claims continued to pay until the 1860s when much of the gold was worked out of the gravel deposits. Like most early settlements, fires ravaged the town during its early years, but there are still many historic buildings and sites to see and explore.

#### **CULTURAL ATTRACTIONS**

The Underground Gold Miners Museum in Alleghany is only open by appointment or during special events. Bring your group or club to the museum for a unique local history presentation including information on the local mines and geology. You also find the famous Original Sixteen to One Mine, which has been in operation for over 100 years, in Alleghany. During the annual gold celebration they do guided tours of the mine, as well as historical walks of Alleghany.

The tiny town of Forest City is its own open air museum. Most buildings date from the 1800s. Old buildings are being renovated on an ongoing basis. Tours of the museum can be arranged.

There is a self-guided walking tour brochure available that detail the town history and sites. Pick up your copy at the mail box in front of the Forest City Dance Hall.











overlooking the town of Downieville sits a cannon which was purchased by Dr. E. G. Bryant in San Francisco, and brought to Downieville on July 1, 1862. It weighs twelve hundred pounds, fires a twelve pound ball and was used for celebrations, special events, and Independence Day, to add a bit of excitement to the day. It once proved to be deadly, due to a premature discharge. Today it sits as a silent sentry at the entrance of Downieville.

Hwy 49 parallels the North Yuba River from the bridge just west of Indian Valley, past Goodyears Bar and into Downieville. The canyon walls and forested hillsides provide a dramatic backdrop to the river and its many seasonal waterfalls. As the river and road wind together through the canyon, recreationists have easy access to swimming, fishing, and camping.

The River Canyon is the area where

Winter in the River Canyon is mild with just a light snow cover. Summers are warm but not overbearingly hot, and the river is right there in case you need a dip!

At Indian Valley you will find an Outpost Resort surrounded by 5 campgrounds on the North Fork of the Yuba River. The Outpost has been servicing campers and travelers since the 1930s.

#### **HISTORY**

The Maidu and Washoe Indians are the first known residents of the Sierra Nevada. In the summers, they came here to hunt and fish. During the fall and winter, they returned to the foothills and valley below. When gold was discovered, emigration from around the world brought a new era to the region. Mining camps and towns sprang up in Sierra County with each gold discovery. Some towns are memories, but many still exist today as windows to our past.

Downieville, county seat of Sierra County, is located on Hwy 49 at the fork of the North Yuba and Downie Rivers. Gold was discovered here in the summer of 1849. By May 1850, Downieville had 15 hotels and gambling houses, 4 bakeries, and 4 butcher shops. 5,000 men wintered in town that year. In the following spring, that population scattered into the surrounding hills and canyons in search of gold. As the population of the area grew, Downieville served as a trading center for the Northern Mines. By the mid-1850s, Downieville was California's fifth-largest town. In 1852, Downieville lost the bid to be the State Capitol to Sacramento by 10 votes. Today, it retains much of its former character.

Goodyears Bar was named for two brothers, Miles and Andrew, who came looking for gold in 1849. In 1862, there were almost 5,000 people and 51 businesses in town, with gold being the main economy. Much of the town burned in 1864 and was never rebuilt, except for the post office which is still in operation. Historic buildings remaining include the Helm's St. Charles Inn and the old Goodyear's Bar Schoolhouse. Built around 1872, it is still used as a community gathering place. It's now a museum, open to

the public, featuring a few different exhibits.

### AND THE SHOW MUST GO ON ....

The Historic Yuba Theatre was build in 1940 and is located at 212 Main Street in Downieville.

This wonderful & unique theater is home to many community events including movies, film festivals, musical presentations, dance classes, school drama and community theater productions and more.

# SIERRA COUNTY SHERIFF'S GALLOWS ...

Located at Gallows Road & Courthouse Square, it was built in 1885, and is the only authentic, standing gallows in California. The gallows were designed to be portable. After its one and only use, the last execution in Sierra County, it was dismantled and stored in the attic of the courthouse, eventually forgotten. Discovered by county employees in 1927, it was reassembled adjacent the courthouse and is a California historical landmark.

MORE INFO: http://noehill.com/sierra/nat1990000118.asp

# CHEERS TO BEERS ....

Summer is calling and what better place to be on a hot July day than in Downieville for the Downieville Mountain Brewfest! Relax and unwind while tasting a variety of popular craft beers. Music, food and beer - a winning combination! Check the brewfest website for dates and details:

**MORE INFO:** www.downievillebrewfest.com


#### **CULTURAL ATTRACTIONS**

The Downieville Museum building dates back to 1852 when it was built as a store by Chinese emigrants. Today it contains informative collections that depict life here from gold rush days to the present. It features a detailed model of turn-of-the-century Downieville as well as logging and mining exhibits. It's open weekends mid-May through mid-October (weather permitting) 11 am-4 pm; daily 11-4 from Memorial Day through Labor Day.

The Yuba Theatre was built in 1940 as a movie theater. Since 1996, it has been the home of the Sierra County Arts Council. It currently has fixed seats for 184 and has been transformed into a professional performing arts venue. Year-round events include presentations of live music, community theatre, dance, school drama productions, booksignings, slide shows, and film. The Banff Mountain Film Festival World Tour comes to Downieville.

Main Street in Downieville is narrow, full of character and lined with trees. wooden boardwalks, historic buildings, and benches for a little rest. It's considered the least changed of all the gold rush towns in California. There is a self-guided walking tour brochure available for Downieville that details the town's history and sites.





Highway 49 parallels the North Yuba River all the way from the River Canyon area, past Loganville and into Sierra City. This scenic drive provides travelers and recreationists easy access to sightseeing, fishing, camping and swimming.

This stretch of road provides a kaleidoscope of terrain and plant communities. The craggy peaks of the Sierra Buttes are a spectacular site any season, whether in the winter and spring when adorned with a tapestry of snow, the fall when the trees glow in autumn colors, or the summer when flowers abound and the water is a perfect temperature for swimming and play.

#### HISTORY

Development of communities and recreation in Sierra County was the direct result of the discovery and search for gold in California. As the roads improved, travelers began to stop and enjoy the beauty and wildlife.

Sierra City was established as a mining town in 1850. By 1852, miners were retrieving gold from several tunnels in the nearby Sierra Buttes. At this time, Sierra City had two large buildings, a bakery shop and several gambling houses and saloons. The buildings were crushed under an avalanche of snow in the winter of 1853, forcing the inhabitants to rebuild at the present lower elevation. The Sierra Buttes Mine was active for 80 years and was the second largest gold producer in Sierra County. A continuous body of medium grade ore was processed efficiently, assuring steady employment. Loganville campground is situated east of the former town of Loganville. In

1889, Luigi Lagomarsino planted an orchard, a clover field, and a garden here. This is an example of a typical homestead of that time. Many of the original miners in Loganville and Sierra City were immigrants from Italy, France, and the British Isles.

#### **CULTURAL ATTRACTIONS**

The Kentucky Mine, Stampmill, and Museum is located just east of Sierra City on Hwy 49. The museum offers guided tours into the underground mine and also into California's only remaining workable gold ore stamp mill. The museum depicts the gold rush era of Sierra County, life in a mining camp, and the local American Indian culture.

Main Street in Sierra City is charmingly narrow and lined with many late 19th century structures, complete with wooden boardwalks. A free walking tour map is available at most Sierra City businesses.

The Masonic Hall, built in 1864, is the oldest building in town and was also the first schoolhouse in town. Sierra City provides dramatic views of the Sierra Buttes. The Wells Fargo building in Sierra City typifies 1870s Federalist Style architecture. This two-story brick structure was historically used as a mercantile store and Wells Fargo Express and Company stage coach stop in the 1870s.



# **SIERRA BUTTES**



### **COUNTRY MARKET BAZAAR MEET & GREET**

July 4 ~ August 6 ~ September 3 ~ October 1. At the Chamber Kiosk located at the corner of Highway 49 & 2nd Street, Loyalton and in Sierraville on select dates. 10am to 2pm. www.eastsierravalleychamber.com

# 'EINS. ZWEI. DREI. ZUPPA'...

What's more fun than Oktoberfest? One in a small Alpine town! Willkommen to Sierra City's annual festival celebrating Oktoberfest. Here you will find live music, beer, kraut and brats, provided by the Sierra City Improvement Group, and vendors lining Main Street for this fun, family event. Join us in early October! Lederhosen are optional but encouraged!

### **A CELEBRATION OF HOT** RODS & LOST YOUTH ....


Find yours at The Big City Rod Run, held on Sierra City's Main Street. Over 100 beautiful cars gather in this cool mountain town for a fun and unique event. They call it a car party and that about sums it up.

MORE INFO: jim@buttesresort.com

#### MUSIC AT THE MINE .... Music at the Kentucky Mine Ampitheater,



way to enjoy an evening of entertainment. **MORE INFO**; sierracountyhistory.org



The Lakes Basin Recreation Area is to the north of the Sierra Buttes, along Gold Lake Road. Bassetts Station is considered the gateway into this outdoors wonderland. Numerous glacially formed lakes add to the unique beauty of the landscape and offer recreation in its most pristine form. Upper and Lower Sardine Lakes, Packer Lake, Salmon Lake and Gold Lake are just a few.

The craggy peaks of the Sierra Buttes are a spectacular site, especially in the winter and spring when adorned with a frosting of snow. There are several excellent views of the Sierra Buttes from Gold Lake Road and along Hwy 49. During the

## A POND TO PONDER....

Sand Pond Interpretive trail in the Lakes Basin, features wheelchair accessible wooden boardwalks that meander through a fern lined path across a wetland with numerous stretches of shallow, clear water. It shows off the flora and fauna of a riparian habitat and provides a wonderful experience for those who cannot hike the typical mountain trail.

# A CONNECTION TO THE PAST ....

The Lakes Basin Petroglyphs were left by the Maidu Indians who lived in this area for at least 1,000-2,000 years. Take Hwy 49 to Gold Lake Road and then turn left on Elwell Lodge Road. The Petroglyphs are about 1/2 mile from this point, on your right.

# **DISCOVER OUR HIDDEN GEMS...**

The Lakes Basin Recreational Area consists of numerous glacially formed lakes. It is located north of the Sierra Buttes, along Gold Lake Road. Bassetts Station is considered the gateway into this outdoor wonderland. It's unique beauty offers recreation in its most pristine form. Sardine, Packer, Salmon, and Gold lakes are just some of these outstanding lakes. Grab your kayak or hiking shoes and be amazed. And don't forget your swimsuit (but stay out of Sardine lake, no swimming allowed)!

# THE BEST VIEW EVER!

This 5-mile hike from Packer Lake Saddle heads up to the historic Sierra Buttes Fire Lookout. At 8,591 ft, it has everything from a 360 degree lookout deck with amazing vistas to some crazy stairs. This is a steep hike and getting to the lookout is not for the faint-of-heart. On a clear day you can even see Mt. Lassen, 100 miles away.

**MORE INFO:** http://alltrails.com/trail/us/california/ sierra-buttes-lookout-from-pct-trailhead

- winter, cross-country skiers and snowmobilers have a unique opportunity to explore a winter wonderland made more beautiful by the rugged mountainous backdrop.
- Yuba Pass, while not in the Lakes Basin proper, also has camping and recreational trails off Hwy 49 on the way into the Sierra Valley.

#### HISTORY

- Development of communities and recreation in Sierra County was the direct result of the discovery and search for gold in California. As the roads improved, travelers began to stop and enjoy the beauty and wildlife. Californians in the late 1800s were very interested in primitive environments for recreation and relaxation. Wilderness camping and mountain climbing were important aspects of this movement with a special appeal to city people as a temporary relief from the frantic pace of urban life. A form of medical treatment known as the "wilderness cure" enjoyed considerable popularity in California during the late nineteenth century and brought many recreationists to Sierra County. By the late 1920s, the Lakes Basin area boasted a number of popular resorts with fishing, swimming, boating, and lodging available.
- Shortly after the mid 1850s, a lodge was built at Gold Lake. Packer Lake was on an early mule-pack trail and in 1926 a lodge was built, along with platform tents and log cabins. Gold Lake Road was constructed in 1913 providing easier access to the lakes and resorts. Bassetts Station, at Hwy 49 and Gold Lake Road, began as a way station over 125 years ago. It continues to provide a rest stop and supply point for travelers. Sardine Lake Resort was constructed in 1941 and multiple guest cabins were added in 1945.

# **RELAX AND LET IT GO**...

Visit the Sierra Hot Springs Resort and Retreat Center, in Sierraville. The resort offers a retreat and workshop center located at the cusp of a beautiful alpine valley and an enchanted forest. The natural springs water is smooth as silk and the pools are a true experience. Here it is impossible to resist the sense of tranquility. For centuries, Native Americans have regarded this land as a sacred healing place. You're now invited to discover its incredible powers for yourself.

**MORE INFO**: www.sierrahotsprings.org

# TOUR DE MANURE...

Pedal through the beautiful Sierra Valley on this bike touring benefiting the Sierraville Fire and Rescue Dept. Metric, half century loops or a 30-mile round trip route give sweeping views with only mild elevation gains. Plans are in process for this event to return in June 2024. Check back next year for more information.

MORE INFO: www.tourdemanure.org

# A ROOM WITH A VIEW ....

The Calpine Lookout Tower was constructed in 1934 by the Civilian Conservation Corps and is one of three remaining examples of the enclosed windmill-style lookout in California. Imagine spending the night in this unique setting of the Tahoe National Forest! The views are stunning, and the hike there a really nice one.

### MORE INFO:

7x7.com/tahoe/escape-sf-tahoes-calpine-fire-lookout



#### **KEEP YOUR EYES OPEN...** for the Sierra Valley Barn Quilt Project. Barn

quilts are painted quilt squares mounted on barns. The Barn Quilt Trails can be found in rural counties throughout America. The trails lead you through the countryside exploring the history, culture, and landscape of the area.

**MORE INFO:** sierracountyartscouncil.org



# THEM, REAL COWBOYS?

The beautiful Sierra Valley is the largest intermountain valley in the Sierra Nevada. It lies at a 5,000 ft elevation, just 35 miles northwest of Reno, NV. Nearly the entire valley floor is comprised of large, privately owned ranches. It is covered with sagebrush scrub, broken by freshwater marshes, grasslands, and riparian woodland. It is a recognized IBA—Important Birding Area—by the Audubon Society. At the right time of year, it is possible to see over 100 species in a day.





#### CALPINE • SATTLEY • SIERRAVILLE • LOYALTON • SIERRA VALLEY

Sierra Valley is part of the continental crust that was created by the same faulting that raised the Sierra Nevada. The vista point on Hwy 49, east of Yuba Pass, provides a spectacular panoramic view of this beautiful sub-alpine valley where Sattley, Calpine, Sierraville, and Loyalton lie surrounded by the majestic mountains of the Sierra Nevada. The scenery varies from conifer and aspen forests, to drier woodland, to a large valley covered with crops, pastures, and wildflowers. Smaller valleys and meadows are laced with meandering streams. Cattle share the pastures with deer and other wildlife. Old ponderosa pine trees are a special feature in the landscape along the South eastern stretch of Hwy 89 near Truckee.

#### HISTORY

The Sierra Valley ranches were settled in the 1850s. The ranches provided dairy products, hay, and cattle for Truckee, the western Sierra County mines and the Comstock Mines. The lumber industry was also part of this healthy agricultural economy and its timber supplied the Comstock mines, Central Pacific Railroad, and fruit industry from the 1860s to the turn of the century. The early 1900s marked a decline in the timber demands with the closing of mines, but the lumber industry continued to be an important aspect of the economy and culture of the valley until the late 20th Century.

By the 1880s it was one of the finest agricultural regions of California.

Since 1853, much of the population has been devoted to cattle raising and farming. Many of the existing ranches and barns were built in the 19th century.

#### **CULTURAL ATTRACTIONS**

Calpine was built as a companyowned sawmill town for the Davies-Johnson Lumber Company and its 500 workers.

Loyalton was originally known as Smith's Neck. In 1863, the loyalty to the Union Cause during the Civil War led to changing the name to Loyalton. In 1901, it was incorporated as a dry town, the size was set at 50.6 square miles. At that time, it was California's second largest city after Los Angeles. Today, Loyalton is the only incorporated city in Sierra County. The Loyalton Museum is located in the old Loyalton Middle School building. The museum features displays on logging, agriculture, the Washoe Indians, and fraternal organizations including the Rebekah Lodge. Outdoor exhibits include logging wagons, a donkey engine, and farm equipment.

Numerous historic barns and farm houses throughout Sierra Valley date back to the 19th century. Many are still in active use. The brick building by the gas station in Loyalton was built around the turn of the 20th century. This building, along with the old grocery store in Sierraville, are two of the few remaining buildings constructed of Sierra Valley brick.

# FIND YOUR NEW FAVORITE THINGS TO SEE & DO IN SIERRA COUNTY

other users.

# MOUNTAIN BIKING

Once the snow melts in the Sierras, the sleepy Gold Rush town of Downieville transforms into a mountain bike mecca, as it's surrounded with world-class downhill and cross-country trails. Downieville has become synonymous with seemingly endless singletrack trails running through heavily forested ridge lines, canyons, and crystal clear mountain streams and rivers.

With the steep and rocky terrain surrounding the Downieville area, none of the singletrack trails are beginner trails. However, there are multiple dirt roads throughout the County for those who lack the technical skills for the singletrack trail system. Many trails are multi-use and maintained by local bike shops through volunteer trail work. Remember bike etiquette and yield to

# YAHOOOOOOO! HOLD ON TIGHT...

The Downieville Classic mountain bike festival features a rugged 29-mile point-to-point crosscountry race following a Gold Rush-era route. The race weekend also includes a 15-mile downhill race and is peppered with crowd-pleasing events like a river-jump stunt competition and mechanical bull rides.

MORE INFO: www.downievilleclassic.com

# )) FIND YOUR COMFORT ZONE & CO!

Once the snow melts in the Sierras, your choice of world-class downhill and cross-country trails running along heavily forested ridgelines, through canyons and along crystal clear mountain streams and rivers, is endless. For beginners to the extreme there's something for everyone.

NOT SUBJECT OF CONTRACT OF CONTRACT.

David Keyes

Mary Davey

The 15 mile, 4000' descent of the world-famous Downieville Downhill starts at Packer Saddle with Sunrise Trail linking up with Butcher Ranch Trail, a 150-year-old mining trail set on steep single track terrain with rock gardens and smooth sections of lush trail. Then the decision is whether to take Third Divide, a super-fast, smooth section of singletrack through the forest, or Second Divide with its steep, rolling singletrack along Pauley Creek. Next is Upper First Divide, an old mining flume following Lavezzola Creek, which links to Lower First Divide Trail following Pauley Creek and dropping into Downieville. Pauley Creek, Big Boulder, and Lavezzola Creek Trails are alternate singletrack trails, which can be ridden from Packer Saddle. Traversing and extra pedaling pays off with fast, narrow trails and numerous rock gardens.

> North Yuba and North Yuba Connector Trails run down river for 14 miles and can be ridden in either direction from Downieville or from Indian Valley. The cross-country singletrack trails challenge with equal climbs and descents. Halls Ranch and Fiddle

Creek Trail run adjacent to the North Yuba Trail and offer heart-pounding climbs, beautiful ridge top scenery, and ripping descents. Bring your expert legs and lungs.

Chimney Rock, one of the most scenic trails in the area, reaches 7200' and can be shuttled or pedaled from Downieville. From the top of Chimney Rock, Empire Creek Trail, Rattlesnake Creek Trail, or Herkimer Mine Trail, plunge you 4000' back to town.

The historic mining town of Forest City sits on the Pliocene Ridge and offers access to a network of incredible singletrack, cross-country trails.

The Downieville Classic is a multi-day mountain bike race and festival. There is a cross-country race that starts in Sierra City, traveling over the Sierra Buttes, and down the trails into Downieville, and the following day is a downhill race on the famous Downieville Downhill. Lots of activities take place during the festival, including a river jump competition, live music, bike expo, and street fair. Downieville offers various shuttle services to Packer Saddle as well as rental bikes.

For great road riding, the Sierra Valley offers unsurpassed beauty and neverending stretches of beautiful meadows, wetlands with uncountable numbers of bird species, free-range cattle, and ranches that have been active since the Gold Rush.



Camping in Sierra County is a dream come true whether you're a couple of friends, a family or even several families, a group on a company outing, or a couple out on a romantic trip. Over 70% of Sierra County is National Forest, and there are many different types of campgrounds all across the county.

Campgrounds range from single sites to large group areas with parking lots that can accommodate horse trailers. Some campgrounds are near rivers and streams; some are at the edges of alpine lakes; and some are tucked into the forest or flowering meadows. All are incredible.

In the western end of the county Fiddle Creek Campground near the North Yuba River bridge is popular. It is easily accessed from Hwy 49 and has excellent river access. Rocky Rest Campground is less developed but also offers amazing access to the river for swimming and fishing. These are just two of the many campgrounds in this area along Hwy 49 and the Yuba River.

Further east along Hwy 49, between Downieville and Sierra City, Loganville provides excellent camping facilities in an area with ample shade with dense oak and fir trees. The Loganville Highway Visitor Center & RV Dump Station on the north side of the highway provides maps and basic RV amenities. There are also several RV parks in the county.

At the eastern end of Sierra City, the Wild Plum Campground provides camping right on the beautiful Haypress Creek with lots of hiking trails nearby. There is also excellent swimming, gold panning, and fishing available right from the campground as well as some amazing hiking trails.

Leaving Hwy 49 at Bassetts, Gold Lake Road takes you into the heart of the Lakes Basin Recreation Area and connects Sierra County to Plumas County near Graeagle. The numerous campgrounds in this area, many directly on a lake, offer several levels of amenities including boating, swimming, fishing, piped and stream water, camping stoves, travel trailer spaces, and sites for horse trailers. Imagine a place where you can have a whole lake to yourself on a summer's night. That's the Lakes Basin.

Small resorts tucked in among trees and lakes offer comfort and amenities for those wishing to forgo the sleeping bag experience. Resorts also provide different levels of services such as prepared meals and housekeeping.

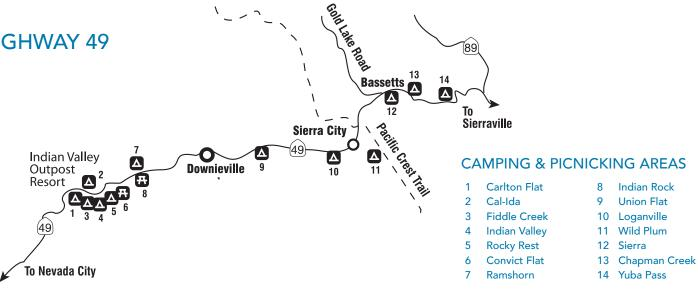
You'll find several campgrounds on the stretch between Bassetts and Yuba Pass along Hwy 49, and there are also many campgrounds along Hwy 89 between Sierraville and Truckee. Groups of up to fifty people can be accommodated at the Prosser Group Campground, which offers opportunities for swimming, cooking stoves as well as space for trailers.



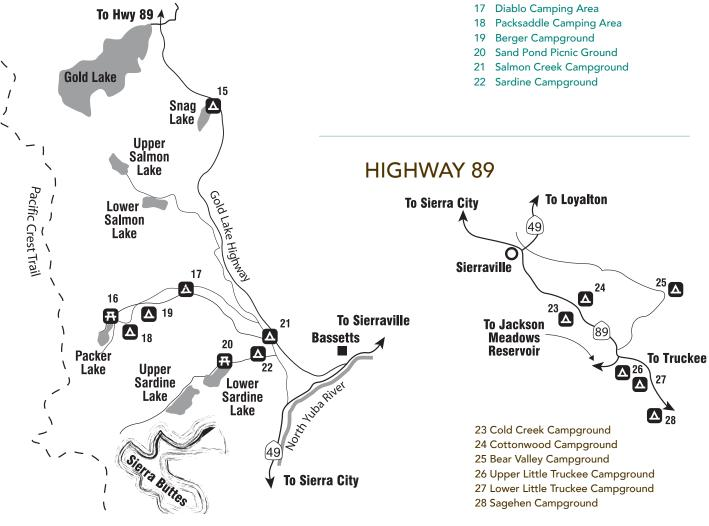




### **HIGHWAY 49**



### SIERRA BUTTES & GOLD LAKE HIGHWAY



# CAMPING & DAY USE

- 15 Snag Lake Campground
- 16 Packer Lake Picnic Ground

# BIRD WATCHING

#### Katherine Genasc

Sierra County is a birdwatcher's paradise. Every area of the County provides outstanding opportunities to see birds both common and rare. And, there are lots of birds!

At dusk, bridges in Downieville are likely to produce swallows and bats foraging for food. During the day Kingfishers, ospreys, and bald eagles feed in the vicinity. The Empire Creek Trail near Downieville passes through large areas of older forests inhabited by pileated woodpeckers, northern goshawks, pine martens, and California spotted owls.

In the Lakes Basin Recreation Area,

THIS ONE'S FOR THE BIRDS... The Great Backyard Bird Count is held in mid-February each year. This annual event takes place world wide and is your chance to help scientists track the health of our bird populations. MORE INFO: www.birdcount.com

Sand Pond Interpretive Trail near Sardine Lake Campground features wheel chair accessible wooden boardwalks that follow fern-lined paths and cross stretches of shallow, clear water. This trail is barrier-free and provides viewing opportunities of a wetland that has been enlarged by a family of beavers. The path also allows visitors to view summer mallard broods and trout close up.

In the Lakes Basin, bald eagles and osprey fish on the many lakes. Many of the meadows in this area such as Church and Howard Meadows provide great viewing of songbirds like the willow flycatcher and various

types of warblers. Trails off the Yuba Pass also provide excellent bird-watching opportunities.

In Sierra Valley, the Carman Valley north of Calpine has 30 to 40 acres of vernal habitat during spring and early summer. This area is an excellent place

to view nesting waterfowl, including wood ducks and shorebirds. The Steel Bridge, located over the headwaters of the Feather River, provides an opportunity to view Canadian geese, great blue heron, sandhill cranes, numerous ducks, and songbirds. This is private property, so please do not explore on foot. Sierra Valley is also the home of grouse, chucker, and California mountain quail.

-ables about rep

Jackson Meadows Reservoir entertains broods of Canada geese, mergansers, mallards, and green-winged teal. Several meadows offer good evening views of mule deer. Bald eagles visit in the late fall. Kyburz Marsh off Hwy 89, 10 miles north of Truckee, is approximately 200 acres of wildlife refuge. It provides wildlife viewing for waterfowl, shorebirds, songbirds, numerous species of hawks, osprey, and bald eagles. Several waterfowl nesting islands are located within the area.



Western Sierra County offers a variety of fishing experiences. With the abundance of lakes in the Lake Basin Recreation Area, as well as many streams and the North Fork of the Yuba River, anglers have options. Spend a little time walking in to Saxsonia Lake for nice rainbows and brookies. A short one-mile four-wheel drive to upper Tamarack Lake can yield cagey brook trout if you are patient. You can get into cut

throat trout after an intense hike off Hwy 49 up to Deadman Lake. And if you are really adventurous, there's the descent to Young America Lake for brook trout and a chance at hold-over golden trout from days of yore.



Just want to get right to fishing? Then head out to one of the many lakes such as Packer, Sardine, Salmon, and Gold that

you can drive to, have boat ramps, and are full of Rainbow and brook trout. Gold Lake will also give up trophy lake to if you know how! Many of these lakes are stocked on a regular basis and yield good takes. Check the wildlife.ca. website for planting schedules.

Bait and tackle can be found at Sierra Hardware in Downieville, the Sierra Country Store in Sierra City, Basse Station in Bassetts, and at Sardine Lake Lodge. Sardine L Lodge also rents row boats with electric motors. Trolling night crawlers behind flashers on Sardine Lake is very productive.

As always check the wildlife.ca.gov regulations to ensure you are in compliance and then spend a few days trying out our Fly fishing is effective on all the lakes from the bank or with float tubes, but the streams and river are the real treat. fisheries. You won't be disappointed.



When rafting or kayaking on the North Fork Yuba River, you travel through the heavily forested Tahoe National Forest, on waters fed by the snowmelt from the majestic 8000+ peaks of the Sierra Buttes.

Despite its proximity to the Bay Area, the North Fork Yuba River is an uncrowded gem, with just three permitted outfitters. Tributary Whitewater Tours, a long-time Sierra County Chamber member, is one of the original companies who pioneered this river for commercial rafting in 1981.

waters for beginners too.



# FISHING

Darby Hayes

The North Yuba offers rainbows, brooks and browns top to bottom. It is currently open all year. All the small tributaries including Salmon Creek, Packer Creek, Haskell Creek, and Sardine Creek are challenging, full of brooks, rainbows and an occasional brown. You can't go wrong with a dry-dropper rig although indicator nymphing and streamers in the deeper pools and runs is more likely to get you into larger fish.

GET	HC	0	KE	D.	
ind eni	ov o	ne c	of th	P	

many great fishing spots in beautiful Sierra County. Sierracountychamber.com alllaketahoe.com https://wildlife.ca.gov/ Licensing/Online-Sales Change These are typically 3-to-5-weight waters.

If you have a 4WD, a cruise down to Gold Valley to Pauley Creek makes for a great day trip and the brook trout are spunky. The North Yuba River below Downieville will give you some bruisers on occasion with lake run fish over 10 pounds caught in the recent past. The Downie River and Lavezzola Creek are excellent fisheries and produce great

w rout	action. Basically, if you see the indication of a year round stream on your map it will have at least wild brook trout in all the shady holes.
gov	
ets ake	Our hatches are of the typical Sierra variety: blue winged olives, pale morning duns, an occasional green drake, little yellow sallies, ants, hoppers, golden stones and the usual mess of caddis with an emphasis on October caddis. There's a fly box in Downieville at Sierra Hardware and in Bassets at Bassets Station. CA Licenses are available in Downieville at Sierra Hardware.

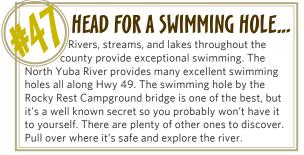
# WHITE WATER SPORTS

During the spring snowmelt, the river provides great Class 4 and 5 whitewater rafting, as well as easier

Kayaking can be done all summer long depending on the level of the rivers, and even at lower flows, the North Yuba River still offers exciting rafting in smaller boats. Tributary Whitewater Tours offers 1–4 day rafting thrill trips on over 35 miles of river, including the Maytag, Moss Canyon, and Rossasco Ravine.

# SWIMMING

#### Mary Davey



Sierra County is a swimmers paradise. Between the North Yuba River, the many creeks and all the lakes there are oodles of places for swimming throughout the county.

As you drive along the river, pull over where safe and see if you can't find yourself a great little spot to take a dip. Or, take of note of where others park, and come back some other time.

In the heart of Downieville, there is a great swimming hole where the Downie River meets the Yuba River, though you'll have competition with eager fishermen.

In the town of Sierra City, accessing the river is a little tricky, but there are plenty of places to get to the river outside of town and many swimming holes nearby. One of the best is by Wild Plum Bridge on Haypress Creek on the way to Wild Plum Campground, and there are several additional swimming holes along Haypress Creek on the way towards the campgrounds. Another great place to swim is by Loves Falls, just east of Sierra City. There are also plenty of places to stop along the river between Downieville and Sierra City or eastward towards the Lakes Basin.

In the Lakes Basin Recreation Area there are numerous lakes and ponds and almost all of them are as made for swimming. Unspoiled lakes reflecting the Sierra Buttes will let you both have fun and relax. Salmon Lake is great for swimming, and a little wading will take you to a fun rock to jump off. Sardine Lake is off-limits as far as swimming goes, but the nearby Sand Pond is great, especially for small kids.

On the eastern side of the County, Jackson Meadows Reservoir is very popular and highly prized for water sports. There are more than 130 campsites, 5 group campsites, and a disposal station available here. This area is best accessed from the Little Truckee Summit at Hwy 89.

These are just some of the many amazing swimming spots available. Get to know a local and maybe they'll show your their favorite spot!



# **GRAB YOUR CAMERA...**

Be prepared to capture some outstanding photos of autumn, our most beautiful time of year. Mother Nature sets the clock for this colorful time of year, usually sometime October through November, when the nights are cool. She uses a palette of bright yellows, orange, and red, to put on a show like no other. Mark your calendar and we'll see you in the fall.

#### GET YOUR HOG CALL ON .... at the Plumas-Sierra County Fair. The fair is a 4-day event

held July 27th to July 30th, 2023, at the Plumas Sierra County Fairgrounds in Quincy. From hog calling to quilts and livestock to carnival rides-come back to your roots at our county fair.



# RULES, WE DONT NEED NO STINKIN' RULES...

The Great Yuba Pass Chili Cook-Off, is always held on the first Saturday in March, at the top of the Yuba Pass, regardless of rain, sleet, or snow. There are no rules, just lots of fun! Bribery is encouraged. Bring your chili and all your gear for a chance to win a second-hand trophy and bragging rights. Judging starts noonish, sharpish.

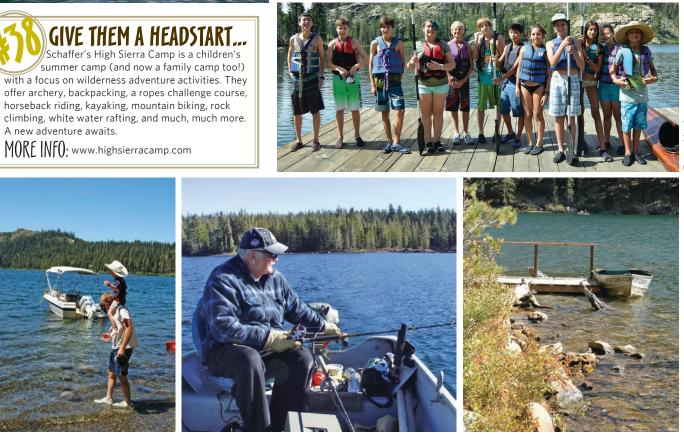
The Lakes Basin Recreation Area has dozens of lakes (some say at least 40!) and provide ample space for recreationists to enjoy solitude and

comfort as well as fun and adventure. Boating is restricted to small boats with small or no motors, though Gold Lake is big enough for larger sail boats as well — and a full day of fun. There are many coves to anchor in, to take a break, and a dip.





A new adventure awaits.



# BOATING

Darby Haves

Kayaking on the many lakes has become a great outdoor sport. Spend the day kayaking on the lake with a picnic on an island for a perfect day.

Jackson Meadows Reservoir. accessed from Hwy 89, is very popular and highly prized for fishing, swimming, camping, wildlife viewing, water skiing, jet skiing, and sailing.

There are over 130 campsites, 5 group campsites, and a disposal station.

Independence Lake, managed by the Truckee Donner Land Trust and the Nature Conservancy, is open yearround for walk-ins, but staffed and available by car, June through October. It's a great area to do hiking, fishing, motor boating, kayaking, picnicking, wildlife viewing, and more. Watercraft are one of the primary ways aquatic invasive species are introduced into waterways. No boats, float tubes or paddle craft from outside the Preserve are permitted. There's an "in-basin' fleet of watercraft available to the public at no charge. By providing a strictly in-basin fleet this risk is greatly reduced.

# SIERRA COUNTY EVENTS


Mary Dave













for your home, you won't find a better selection than right here in the middle of the Tahoe National Forest (TNF). Get a permit to cut your very own tree or, let the Downieville Lions Club do the leg work for you, and get a tree at one of their fresh tree lots in Downieville and Sierra City. Available starting mid-November





WINE IN THE WOODS...

an afternoon of wonderful wines, hors d'oeuvres and live

music. Contact 862-1151 for more info.

Join us in Sierra City on September 30, 2023 for



Winter is a great time to explore the Lakes Basin Recreation Area. All over Sierra County winter trails for skiers, snowmobilers, and snowshoers wind through valleys and hills and around beautiful alpine lakes. Miles of groomed roads and trails offer excellent cross-country skiing and snowmobiling.

Bassetts Station at the intersection of Hwy 49 and Gold Lake Road is a favorite staging area for snowmobilers and cross-country skiers. It is complete with a general store, cafe, restrooms and gas station. Gold Lake Road is the main access

route to many miles of trails. The trip to Graeagle in Plumas County, through the Lakes Basin from Bassetts, is a favorite among local snowmobilers. Yuba Pass Snow Park, 13 miles north east of Sierra City, accesses trails that reach the Little Truckee Summit staging area, Jackson Meadows reservoir and Bassetts staging area, traveling through the woods on forest service roads. Lunch Creek Trail is a cross-countryskiing-only trail. Tubing, sledding, snowshoeing, and snow camping round out the winter fun in this large snowpark facility. Snowpark permits are required.







# SNOW SPORTS

Buy them online at http://ohv.parks.ca.gov/

Sierra Buttes Snowbusters snowmobile club holds monthly meetings in the winter and hosts numerous events through the season, such as group rides on weekends including a dinner ride to Sierraville. The annual Spaghetti Feed raises money for scholarships which are awarded to graduating seniors from Downieville High School and members' families each year.

**BUILD A SNOWMAN...** For many, Sierra County is a great

day or weekend trip. Without the traffic and lines, you can have an enjoyable weekend in one of the most beautiful places in California-not just in the summer.

# GET YOUR CHILL ON ....

Winter is a great time to explore the wilderness of the Lakes Basin Recreation Area. Whether snowmobiling, backcountry skiing, cross country skiing, snowshoeing, or sledding is your passion, a winter wonderland of trails that wind through valleys, hills, and alpine lakes await.

MORE INFO; shoptomssnowmobile.com

The Little Truckee Summit area located between Sierraville and Truckee on Hwy 89 provides many winter trails, restrooms, and plenty of parking. From here you can follow groomed trails up to the Gold Lakes Recreation Area via the Yuba Pass.

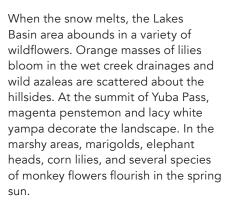
> There is also excellent cross-country skiing on Henness Pass Road east of Hwy 89, the Wheeler Loop traversing the Kyburz Flat area, an area where snowmobiles aren't allowed. The Treasure Mountain Loop in the Little Truckee Summit area provides groomed trails for both snowmobilers and cross-country skiers. Other groomed trails in this area include the Pass Creek Loop, which leads to Jackson Meadows Reservoir and the Prosser Creek Connection Trail, which travels from the Summit along Prosser Creek downhill into Nevada County, where it ends near Prosser Lake.



# WILDFLOWERS

#### Mary Davey

Due to the elevation, Sierra County provides one of the longest seasons for wildflower viewing in California. In spring, dogwood blooms profusely in the forest and massive patches of monkey flowers invade the wet seeps of canyon walls. Scotch broom adds brilliant patches of yellow. Summer provides an abundance of flowers and in the fall the dogwood puts on a second display of fiery orange and deep pink.



In Sierra Valley, fields of red, blue, and orange flowers flow with the breeze during springtime in large swaths of green. Along the waterways, many marshland plants and several species of buttercups paint a picture of color and serenity.





SCHOOL'S NOW IN SESSION... The San Francisco State University's Sierra

Nevada Field Campus is located just outside

Sierra City. They provide a large number of summer

classes open to the public. From flora to fauna, you

can learn about fungi, birds, drawing, sketching, and

painting, natural history, ecology, and much more.

MORE INFO: www.sierra.sfu.edu

# WILD LIFE


#### Darby Hayes

Sierra County is home to many mammals such as black bear, foxes, and raccoons. There are also mountain lions and coyotes present but not so visible. It's important to remember this is truly a wild area and to always be aware of your surroundings whether you're taking a walk along a trail or hanging out by the river.

Among other critters, there are plenty of rattlesnakes, so be careful when out hiking. Never put a hand over or step above an area that is not clearly visible. Rattle snakes are commonly found in rock crevices

and heavy brush. Be especially aware when you travel with a dog.

In the spring, the Downieville deer herd moves to the higher elevations to fawn. Sierra Valley, in addition to the ranch cattle, is also home to Nevada mule deer. Antelope Valley is an excellent place to observe deer fawning areas. If you see a lone fawn, please don't touch it. Its mother is nearby. The Smithneck Creek area off Smithneck Road travels through extensive aspen groves with scenes of beaver activity-dams, stick lodges, and beaver-logged timber.



#### Mary Davey

With so much of the county not developed (approx. 70% is National Forest) Sierra County is an off-road person's playground. Explore, but please be careful with our land and only drive on legal trails.

Just NW of Downieville, Chimney Rock, Fir Top, and Poker Flat are three great OHV, 4WD, and dirt bike routes. Chimney Rock goes by the Saddleback Lookout and is exceptional for bikes, as is the Poker Flat trail. A trail-rated SUV, some experience driving difficult back-country, a map, time to spare, and a picnic with you means you can visit the ghost towns of Poker Flat and Howland Flat, crossing Canyon Creek towards Lost Sierra's La Porte.

The Lafayette Ridge OHV Trail near Alleghany takes adventurers through heavy brush that gradually opens up to a stunning, panoramic view of the Middle Yuba River. Many of the off-road trails in this area were once the trails of miners, traders, and mule teams. Drive Henness Pass Road from Camptonville to Verdi. 4WD, a detailed map, compass, and dedicated map reader is strongly recommended! It links the southern part of the county from east to west with historical sites along the way.

Lookout parking lot and then



Almost everywhere you turn in Sierra County you will find a rich history of gold discovery (even modern day gold discoveries). You can have your own gold adventure on any level here; whether it's visiting historic sites, finding your own gold on the river or staking your own gold claim.

Sierra County is open to many different methods of gold recovery from gold panning, river sluicing, metal detecting, underwater sniping, dry washing, and much more. Camps and day use areas provide places to go recreational gold prospecting.

Make sure you are in a designated area for recreational gold prospecting and mining, and always respect posted mining claim signs. Remember to check with the local authorities and/or the Bureau of Land Management (BLM) before prospecting or mining anywhere in Sierra County to be sure that you are not on a private gold claim.

The Underground Gold Miners Museum in Alleghany and the Kentucky Mine Museum in Sierra City are local resources to help you on your mining adventure.

# OFF-ROAD / 4WD

In Sierra City and the Lakes Basin recreation area there are many off-road trails popular with 4WDs, including the Sierra Buttes trail which runs from the most scenic transfer station in California (Sierra City's), to the Sierra Buttes

on to Packer Saddle, traversing the southwestern face of the Buttes with breathtaking views. Don't miss the actual lookout, a short (if steep) hike from the parking lot. There is an amazing viewing platform that runs all around the lookout for 360° views. Not recommended for anyone with fear of heights. Don't forget your camera!

The Lakes Basin has numerous offroad vehicle or 4WD trails ranging from moderate to most difficult. The trails pass through a variety of terrain and offer fishing, wildlife viewing, and exceptional scenery. The area around Gold Lake is a favorite for ATVs and in the winter, snowmobilers.

In the Sierra Valley, The Bear Valley Loop OHV Trail near Sierraville is 18 miles of pure exhilaration and scenic beauty. The trail is open late spring to fall.





A visit to the Kentucky Mine and Museum (located on Hwy 49 near the town of Sierra City), is a unique opportunity for you and your family to step into the world of the gold seeking miners who worked the mines and built the towns that made California the Golden State. Open Memorial Day weekend through Labor Day.

MORE INFO; www.sierracountyhistory.org



# TRY YOUR LUCK...

at gold panning. Almost everywhere you turn in Sierra County you will find a rich history of gold discovery. You can have your own gold adventure on any level here. Whether it's visiting historic sites, finding your own gold on the river, or staking your own claim. Remember to check with local authorities and/or the Bureau of Land Management before prospecting or mining anywhere to be sure you are not on a private gold claim. Explore the Original Sixteen to One Mine and Museum

MORE INFO: www.origsix.com



Sierra County Chamber of Commerce 1-800-200-4949

# HIKING & BACKPACKING

Easy to extreme level hiking trails abound in Sierra County. Always bring a map and plenty of water!

In the Plicoene Ridge area, most of the country around the towns is quite rugged and undeveloped with few groomed trails, but the historic Henness Pass Road provides hiking for the adventurous.

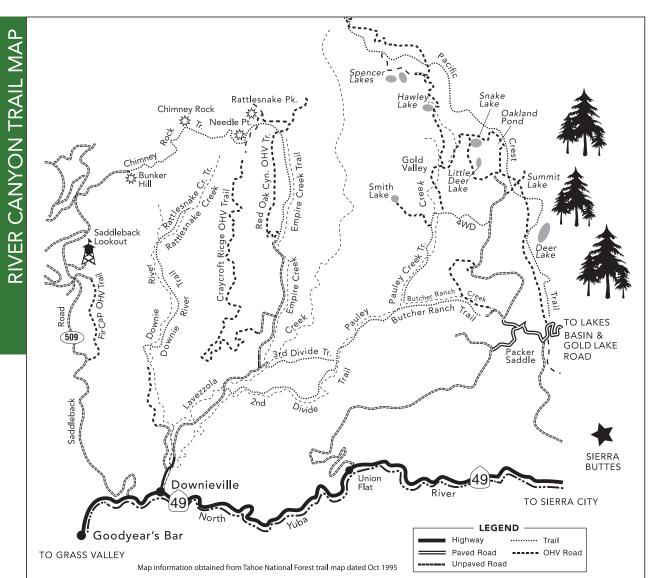
West of Downieville, a fully accessible trail passes gently through 500 ft of terrain from the Fiddle Creek Campground to the North Yuba River, just off Hwy 49. The Saddleback Trail climbs up mountainous terrain to the Saddleback Lookout where spectacular views can be seen and photographed. The Canyon Creek Trail provides level ground and a scenic path alongside the North Yuba as it makes it way towards Bullards Bar. You'll pass through an old miners camp at Shenanigan Flat. The River Trail, starting at the parking lot behind the courthouse in Downieville is an incredibly beautiful hike along the rushing river, with several easy-to- get-to swimming holes.

The Pacific Crest Trail (PCT) winds itself through Sierra County near Sierra City. It crosses Haypress Creek and then emerges at the North Yuba at Loves Falls, just a mile or so north east of Sierra City. Sierra City is a popular stop-over for weary PCT hikers, a great place to stock up on provisions, fatten up on burgers and ice cream, and get a comfortable night's sleep in a bed.

Loves Falls are spectacular and a must for Sierra City visitors as it's a nice and easy walk from Hwy 49 just east of town on a leaf-covered woodsy path.

The Wild Plum Loop Trail starts near the Wild Plum campground and meanders alongside Haypress Creek through riparian hardwood communities that provide a rich birding experience.

If you continue on the PCT northward



#### **FIND YOUR WILD SIDE...** Over 50 miles of the Pacific Crest Trail (PCT) pass through Sierra County. The trail's 2,663 miles run from the California/Mexico border to the Washington/-Canadian border. Grab your backpack and go!

MORE INFO; www.pcta.org/discover-thetrail

### TAKE A HIKE...

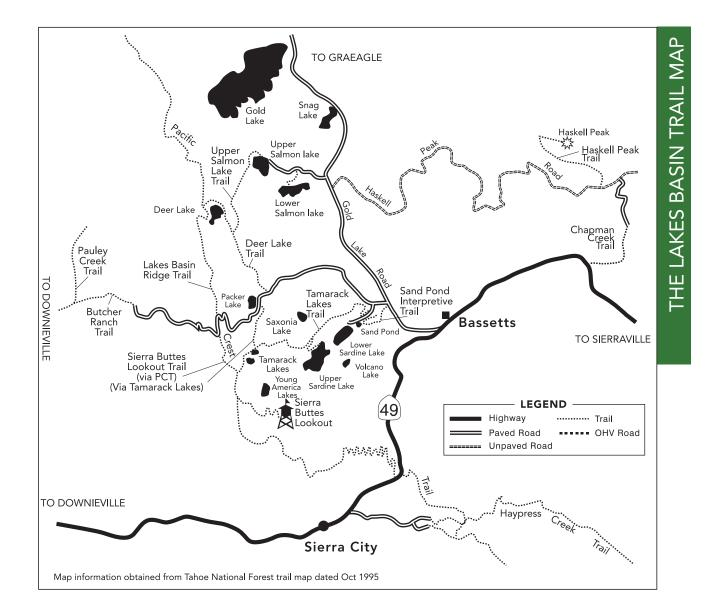
It's been said that you can't be in a bad mood when taking a hike in the forest. Easy to extreme hiking trails await you in Sierra County. Hikes in this region are what dreams are made of.

> as it crosses Hwy 49 near Loves Falls, it climbs in a series of switchbacks across the southwest face of the Sierra Buttes, right above Sierra City, providing an magnificent view. As you get closer to the top of the Sierra Buttes, the PCT provides an interesting trail detour, the Sierra Buttes Lookout Trail. Whether

you are coming along the PCT from the south or north, or just parked your car at Packer Saddle, do not miss the Sierra Buttes Lookout. The hike there is steep and challenging, but well worth the effort. There is an amazing viewing platform that runs all around the lookout for 360° views. This is definitely not recommended for the faint of heart or anyone with fear of heights!

The Lakes Basin offers many options for nice shorter walks along lakes. Sand Pond Interpretive Trail shows the flora and fauna of a riparian habitat and is accessible to wheelchairs. It provides a wonderful experience for those who cannot hike the typical mountain trail.

Trails in the Sierra Valley area range from easy walks to rigorous climbs through thick conifer forests. The Cottonwood Overlook Trail is light to moderately difficult and provides panoramic views of the valley in several places along



the trail. The Cottonwood Creek Botanical Trail uses trail markers and a corresponding brochure to identify and describe trees and other plants on this easy walk. Dedicated hikers can climb the steep Badenaugh Trail up to the Babbit Peak Lookout for an outstanding panoramic view of parts of eastern California and western Nevada. Mountain bikers and equestrians share this trail with hikers.

The Jackson Meadows Reservoir area features the Woodcamp Creek Interpretive Trail, which provides an educational and moderately difficult hike with 18 points of interest spelled out in a brochure. The Pacific Crest Trail can be accessed from the Jackson Meadow trail head. The Kyburz Flat interpretive area on Henness Pass Road east of Hwy 89 between Sierraville and Truckee explains the history of three different peoples who inhabited this beautiful mountain meadow starting 2,000 years ago.

#### **RIVER CANYON**

#### ALLEGHANY

CASEY'S PLACE, 234 Main St. 287-9809

#### DOWNIEVILLE

LA COCINA DE ORO. 322 Main St., 289-3584

#### SABRINA'S AT THE FORKS. 308 Main

*St.*, Restaurant, bar and deli, coffee and espresso, river gear rentals, 289-0155, www. theforksatdownieville.com. sabismith@hotmail.com, Facebook: Sabrina's At The Forks.

ST. CHARLES PLACE. 101 Commercial St. A great place to soak up small town entertainment in the local atmosphere while enjoying your favorite cocktail. Open all year. stcharlesplace.com; 289-3237

TWO RIVERS CAFE. 116 Main St. 289-3540

#### INDIAN VALLEY

#### INDIAN VALLEY OUTPOST RESORT.

4601 Hwy 49, Camptonville. 289-3349. www. campingyubariver.com; infiniteindianvalley@ gmail.com; Camping resort on North Fork of the Yuba River. Restaurant, pub and store. Restaurant and pub open 8am-9pm May through October. Store open July 1 -September 4, 7 days a week.

#### SIERRA BUTTES

#### SIERRA CITY

RED MOOSE CAFE & INN. 224 Main St. 862-1024. Open year round serving Breakfast & Lunch. 8am-2pm, Seasonal – hours vary depending on time of year. Catering available. Rental rooms available. Email: EB570@gmail.com

SIERRA COUNTRY STORE. 213 Main St. Smack dab in the heart of town. Offers everything from hearty breakfast burritos and fresh deli sandwiches to mouthwatering cheeseburgers and pizzas. Stop by for all your needs; ATM, WiFi. See webcam on our website. Open all year. sierracountrystore.com; 862-1560

SIERRA PINES RESORT (formerly Herrington's Sierra Pines), 104 Main St., Fine dining restaurant and bar open 7 days, May - October for breakfast and dinner. Patio dining available. From November – April we operate as a B&B, serving dinner to guests as needed and to the public on scheduled Saturdays. Check facebook and our website for updates to hours: www.sierrapinesresort. com; info@SierraPinesResort.com; or Facebook: SierraPinesResort. 530-862-1151.

SORRACCO'S SALOON. 203 Main St. The oldest building on main street (circa 1851). The John Sorracco Hotel was established in the 1880s. In 1949, Sorracco's grandson Buddy Zerga & Walter Loffmark reopened as the Zerloff Hotel which closed in 1990. The present owners re-opened the bar as Sorracco's Saloon in 2001. Enjoy fine wine, spirits and micro brews in the bar, on the patio or on the covered front porch. Open all year. Dog friendly. 862-1130

### LAKES BASIN

#### BASSETTS

**BASSETTS STATION.** A historic business located at the gateway to the Lakes Basin Recreational Area, providing a general store, cafe, gas, diesel, propane and motel accommodations. bassettsstation.com: info@bassettsstation.com; 862-1297

#### THE LAKES

GOLD LAKE LODGE. 7000 Gold Lake Forest *Highway*. Rustic mountain lodge in the heart of the Lakes Basin with restaurant open to the public. Hearty meals. Breakfast is walkin. Call for dinner reservations (seatings at 5:30pm and 7:30pm) 836-2350. Mid-June to mid-Sept. goldlakelodge.com

PACKER LAKE LODGE. 3901 Packer Lake Lodge Rd. 862-1221. www.packerlakelodge.com. packerlakelodge@gmail.com.

SARDINE LAKE RESORT. Fine dining in a beautiful lakeside setting. Filet Mignon, rack of lamb, seafood, chicken and a couple of nightly specials. Reservations requested. Dining room closed Mon & Tues. Open 8am-10pm Wednesday through Sunday and 8am-4pm Monday and Tuesday. sardine@ sccn.net and Facebook: SardineLakeResort. Open mid-May to mid-October. sardinelakeresort.com; 862-1196

### SIERRA VALLEY

#### LOYALTON

**GOLDEN WEST SALOON**. 711 Main St., 993-4467

THE DRIFTER'S TABLE, 820 Main St. Serving dinner using fresh local produce, seasonal fare, ever changing menu. Call for reservations. Open Friday-Sunday at 4pm. May through New Year's Eve. 993-4312. www.thedrifterstable.com; drifterstable@ gmail.com.

#### TIMBER CAFE. 700 Main St.

WHITE'S SIERRA STATION. 508 Main St., 993-1212. Celebrating 100 years! Continuous family owned and operated since 1923. A convenience store open year round Monday-Saturday 6:00am - 6:00pm. Closed Sundays. We sell fuel (available 24 hours), tires, auto repair. A wonderful deli with hot and cold sandwiches, soda, beer, snacks, ice, hot & cold beverages, Leanin Tree cards, Blue Bunny ice cream. Headquarters for Jefferson swag – Sierra & Plumas Counties. www. whitessierrastation.com, wssi122@psln.com, Facebook: White'sSierraStation,Inc.

#### SIERRAVILLE

THE FARMHOUSE CAFE. 101 E. Main St.

LOS DOS HERMANOS. 101 Battelle St., 994-1058

SIERRA HOT SPRINGS. 521 Campbell Hot Springs Rd. A non-profit retreat and workshop center at the cusp of Sierra Valley. Offering day use, historic overnight accommodations, camping, massage and spa treatments & organic meals. Open all year. sierrahotsprings.org; 994-3773

SIERRAVILLE SERVICE & COUNTRY **STORE.** 126 S. Lincoln St./Highway 89. Open all year. 994-3529

SMITHNECK FARMS ESPRESSO. 107 East Main St., 320-9907





community. Meets on 3rd Monday of each month. 289-3595 for info.

PLIOCENE RIDGE

UNDERGROUND GOLD MINERS

MUSEUM. 356 Main St. Educational & fun,

exhibits touch on local history, geology &

gold mining, including tales of underground

gold miners. Videos tell the history of hard

rock mining & document recent history at

the 16 to 1 Mine. The gift shop features

gold laced quartz specimens and jewelry

from the 16 to 1 Mine as well as souvenirs,

Open Saturday-Sunday Noon-4pm Memorial

books, maps & t-shirts. Open seasonally.

Day-Labor Day and by appointment.

Admission fee: \$2. Dog friendly. www.

**GOODYEARS BAR MUSEUM.** 525 Toll

about Native Americans, the Chinese

Influence; the Old School House and

Mining. Open weekends, July 6th-Labor

DOWNIEVILLE DAY SPA AT LA SIERRA

for women, men & children. Hair cuts,

**BEAUTY BOUTIQUE.** 309 Main St. Services

coloring, highlights, perms. Retreat facials,

spa manicures & pedicures, body waxing,

party service packages. Complete line of

professional products for home care. Hair

**DOWNIEVILLE GROCERY.** 101 Sunnyside Dr.

"Best Grocery Store in Town." Swing in for

those must have Grocery-Produce-Dairy-

**DOWNIEVILLE LIBRARY.** *Native Daughters* 

Hall. 118 Commercial St., Open all year. Tues.

**DOWNIEVILLE LIONS CLUB.** A volunteer

welfare of organizations & members of our

service organization promoting the

10am-2pm, Thurs. 12pm-4pm. 289-3544

7 days a week, year round. 289-3596

Beer-wine-Liquor-Ice-Propane items. Open

care, nail care, skin care, make-up, bath

& body & great gifts. Gift Certificates

available. Come relax! Open all year.

downievilledayspa.com; 289-3504

airbrush tanning, massage. Bridal & special

Bridge Rd. Displays, collects, preserves and

interprets objects and materials pertinent

to Sierra County History. Features exhibits

undergroundgold.com; 287-3330

**RIVER CANYON** 

**GOODYEARS BAR** 

Day weekend. 289-3297

DOWNIEVILLE

ALLEGHANY

DOWNIEVILLE MUSEUM. 330 Main St., Open Fri. through Sun. 11am-4pm. Mon. through Thur. by appointment/docent availability. Contact hangman@jps.net, 289-3506.

#### Mountain bike rentals and shuttles. Open 8am-5pm 7 days a week April-November. www.downievilleoutfitters.net. info@ downievilleoutfitters.net. Facebook:

FEATHER'S FLOWERS NURSERY GARDEN. 307 Main St. Open Wed-Sun 9am-4pm 289-3584

MICHELLE BURR CREATIONS. Photography and hand-made creations. Monday-Friday 8am-5pm. 289-3301.

SABRINA'S AT THE FORKS, 308 Main St. River Gear Rentals. Restaurant, bar and deli., coffee and espresso, 289-0155, www. forksatdownieville.com. sabismith@hotmail. com. Facebook: Sabrina's At the Forks

#### SIERRA COUNTY ARTS COUNCIL & THE YUBA THEATRE. The mission of the Sierra County Arts Council is to bring together community and art. Home of Sierra Turnpike Players, & offices of Sierra County Arts Council. Music, theatre, dance, school plays & film. The Banff Mountain Film Festival World Tour has three showings each April. Open all

SIERRA HARDWARE & SPORTING

GOODS. 305 Main St. General retail, hardware, paint & sporting goods. Hunting & fishing licenses. DFM Agent. Tackle, sporting & camping supplies. Plumbing & electrical. Open all year. Dog friendly. Summer -Monday -Saturday 9am-6pm; Sunday 9am-3pm. Winter: Tuesday – Saturday 9am-5:30pm. Closed Sunday and Monday. 289-3582.

SIERRA BUTTES TRAIL STEWARDSHIP.

The Sierra Buttes Trail Stewardship is committed to building and maintaining trails to be enjoyed for generations to come. Building sustainable recreation-based communities through stewardship, job creation, and world class events. Providing quality outdoor experiences through trail construction and maintenance. 530-283-2426. kyla@sierratrails.org



DOWNIEVILLE OUTFITTERS. 310 Main St., downievilleoutfitters. 289-0155

mburrcreations@yahoo.com

year. sierracountyartscouncil.org; 289-9822

YUBA GALLERY. 208 Main St. The Yuba Gallery features locally inspired arts & crafts. Open Thurs–Sun 10am–4pm. 289-9822

YUBA THEATER-SIERRA COUNTY ARTS **COUNCIL.** 212 Main St. The Yuba Theatre features a variety of entertainment and programs throughout the year. 289-9822

#### INDIAN VALLEY

**INDIAN VALLEY OUTPOST RESORT.** 4601 Highway 49. Camptonville. 289-3349. www.campingyubariver.com, infiniteindianvalley@gmail.com. Outdoor activities throughout the summer season. Call or check website for details.

### SIERRA BUTTES

#### SIERRA CITY

HARMONY LODGE #164 F AND AM, 221 C Main St., Lunar lodge open Thursday after the Full Moon. Contact Mike Galan 289-3595 or michael.galan@sbcglobal.net for more information.

#### **KENTUCKY MINE HISTORIC PARK &** MUSEUM/SIERRA COUNTY HISTORICAL

**SOCIETY.** *Hwy 49*, just east of Sierra City. Explore mining artifacts, a Chinese settler exhibit, stamp mill, photographs & more. Picnic facilities. Gift shop with prints, original art, native gold, artifacts & jewelry. Books on area history, geology & flora. Summer amphitheater concerts. Memorial Day-Labor Day, Open Daily during the season 10am-4pm. Weekends after Labor Day through mid-October. Tours of working stamp mill, gold mine & miners cabin 11am & 2pm. sierracountyhistory.org; museum@ sierracountyhistory.org and the Facebook: Kentucky Mine and Museum. 862-1310.

MUSIC AT THE MINE A summer concert series held at the Kentucky Mine Amphitheater during the months of May through September and underwritten by the Sierra County Historical Society. Contact Chris Stockdale 277-6408 or cstockrock@gmail.com. www. sierracountyhistory.org. Facebook: Music at the Mine.

SIERRA BUTTES SNOWBUSTERS. An organization dedicated to promoting and enjoying the sport of snowmobiling. Become a member and join in on the fun. Conditions permitting, we hold club runs

once a month during the winter, an annual holiday dinner, an ice fishing competition for the kids, and a lasagna feed to raise funds for scholarships. The scholarships are awarded to graduating seniors at Downieville High School and family members of the club. For memberships please call Sharon Grenier at 862-1577 for info.

SIERRA CITY LIBRARY. Main St. Open all year. Tues & Thurs 11:30-3:30. 862-0210

SIERRA CITY MERCANTILE. 221 Main St. Open Saturday and Sunday Memorial Day through mid-December. Peak season -Wednesday through Sunday - 10am-3pm. goldbluff2@gmail.com

SIERRA COUNTRY STORE. 213 Main St. Smack dab in the heart of town. Stop by for all your Grocery-Meats-Produce-Beer-Wine-Liquor-Camping-Fishing-Ice-Deli-Catering-Gifts and more-needs. ATM, WiFi, and up to the minute weather station available. See the webcam on our website. Open all year. sierracountrystore.com; 862-1560

#### SIERRA PINES RESORT TROUT POND. 104 Main St. Trout fishing available for all

ages from 10am – 1pm daily. All supplies provided and we will clean and ice pack your catch to take home. 862-1151.

#### LAKES BASIN

#### BASSETTS

BASSETT'S STATION. 100 Gold Lake Road. 862-1297. www.bassettsstation.com. info@ bassettsstation.com. Café, general store, motel, gasoline, diesel and LPG. Store open 8:00 AM to 6:00 PM, gas available 24 hours.

#### THE LAKES

SALMON LAKE LODGE RESORT. Summer resort, family-oriented, 10 tent cabins, 4 cabins, boat rentals. Open

late May through mid-October. Dog friendly. www.salmonlakelodge.com. salmonlakereservations@gmail.com. 852-0874 (Message).

SARDINE LAKE RESORT. Open daily for boat rentals, tackle & bait, coffee, off-sale beer & cold drinks until 6pm. Mid–May to mid-Oct. sardinelakeresort.com; 862-1196

#### YUBA PASS

SHAFFER'S HIGH SIERRA CAMP. 38782 State Highway 49. Kids and teens thrive at our overnight wilderness adventure camp program. Accredited for over 20 years, your child will gain confidence, build social skills, make friends and have fun all while being nurtured by mature, caring adults. Open June to August 7 days a week. 415-897-0316. www.highsierracamp.com. lisa@ highsierracamp.com.

#### SIERRA VALLEY

#### CALPINE

HARVEY FARMS. 916-217-8220. www. annagotwool.com

"NEIGHBORS" MUSICIANS FOR HIRE, JAN DRUMMOND & ART FRANCO, P.O. Box 37, Calpine, CA 96124, 994-3649 or 994-3669 jndrummond123@gmail.com

#### PLUMAS-SIERRA CATTLEWOMEN. P.

O. Box 166, Calpine 96124, (530) 320-0764. A connection of women interested in promoting agriculture in the classroom and beef in our communities. www. plumassierracattlewomen.org

#### CHILCOOT

**GOODWINS GENERAL STORE.** 94139 Highway 70, Chilcoot, CA 96105, 993-4683

KJL FASTENERS. 94601 State Route 70, Chilcoot, CA 96105, 530-993-6800, ray@ kjlfast.com

#### LOYALTON

EAST SIERRA VALLEY CHAMBER OF **COMMERCE**. P.O. Box 366, Loyalton 96118. Sponsors local businesses and encourages visitors to our area with events. info@ eastsierravalleychamber.com; www. eastsierravalleychamber.com

HAIR FAIRE, RANDI DURNEY, 703 Main St. 993-4678

LEONARD'S MARKET, 606 Main St., 993-4397

LOMBARDI MERCANTILE. 402 4th St. 519-2704

LOYALTON LIBRARY. 511 Main St., Open Wed-Fri, 1pm-5pm. 993-1105

LOYALTON THRIFT STORE, "LOYALTON'S MACY'S". City Hall Building. Open Tuesday -Friday, 10am-2pm. 993-4770 for info

MILTON GOTTARDI MUSEUM. 605 School St. Right off Hwy 49 behind the Loyalton Pharmacy building, open Memorial Day weekend. Open by appointment only during winter. 993-4012 or 993-6750

MOUNTAIN FEATHER MASSAGE, LOLA GARZA, P.O. Box 723, Loyalton, CA 96118, 993-4852, lolaegarza@gmail.com

MOUNTAIN GARDENS. Kaytee Puckett. 251-3546. www.mtgardensyardscapes.com MUSICA SIERRA. www.musicasierra.org

SIERRA SUNRISE MASSAGE. 411 2nd St... Lovalton, CA, Leanna Glennon, 448-2287

#### SIERRA VALLEY EVENT CENTER &

SKATEBOARD PARK. Horseback riding, off-road vehicles, hiking, fishing and hunting Call 993-6750 for info

SIERRA VALLEY HOME CENTER. KIM FOLCHI, 411 Main St., 993-4331, fax 993-4094

BETTY THATCHER, ARTIST. P.O. Box 944, Loyalton, CA 96118, 993-1707

WHITE'S SIERRA STATION. 508 Main St, Celebrating 100 years! Mechanic shop, 3 tire deliveries per week. Gas - regular and unleaded and diesel. Convenience store and deli. Open Year Round. Monday-Friday 6am-6pm, Saturday 6am-5pm. Closed Sunday. 993-1212. www.whitessierrastation. com. wssi122@psln.com. Facebook: White's Sierra Station, Inc.

#### TRUCKEE

**TIP PRINTING & GRAPHICS. JOEL** 

**GRESSEL**, 12177 Business Park Dr., Suite 9, Truckee, CA 96161, 587-3551, 913-9365, fax 587-7926, joel@printtip.com

#### QUINCY

PLUMAS-SIERRA COUNTY FAIR, 62 acre Event Center featuring the annual Plumas-Sierra County Fair. This year's fair runs from July 28-31, 2022. 204 Fairground Drive, Quincy, 283-6272. www.plumassierracountyfair.net email: johnsteffanic@ countyofplumas.com

#### SACRAMENTO

CAPITAL GRAPHICS, INC. 2920-36th St., Sacramento, CA 95817, Open Monday-Friday 8:00 am - 5:00 pm. Provider of printed products and advertising specialty products. (916) 455-2777. www.capgraph.com. seldridge@capgraph.com.

#### SATTLEY

**COUNTRY CLASS COLLECTIBLES.** Corner of Highways 49 & 89 and A-23 (Sattley Junction), 394-0615 or (513) 309-6369. A collectibles store, selling Indian (Native American) art and items, jewelry, stained glass, minerals and western items. Located in the historic Sattley Store. Open May-October. Thurs-Monday 10am-6pm (open on holidays during this season). Closed Tues & Wed. Fri-Sun open 9am-6pm. Find us on google business and google maps under Sattley Cash Store.

#### SIERRAVILLE

SIERRA HOT SPRINGS. 521 Campbell Hot Springs Rd. A retreat & workshop center at the cusp of Sierra Valley. Here, it is impossible to resist the overwhelming sense of tranquility. The natural spring water is as smooth as silk & the pools are a true experience. Offering day use, historic overnight accommodations, camping, massage & spa treatments & organic meals. Open year round. info@ sierrahotsprings.org, sierrahotsprings.org; 994-3773

All phone numbers are area code 530 unless otherwise noted. See www.sierracountychamber.com for more information

#### SIERRA VALLEY FEED & RANCH SUPPLY.

101 Main St. Feed supply store, fencing, vaccination for cattle, etc., clothing, gifts, bags, Twisted X, jewelry, etc. Open Year round. Summer hours: Monday-Friday 9am-5pm and Saturday 9am-3pm. Winter hours: Tuesday-Friday 9am-5pm and Saturday 9am-3pm. 994-3091. sproen@aol. com. Facebook: Sierra Valley Feed & Ranch Supply.

SIERRA VALLEY YAKS. A small familyowned ranch in the Sierra Valley. We offer domesticated vak meat and fiber, and are committed to producing a high-guality grass-fed product in a sustainable and responsible manner. P.O. Box 300, Calpine, CA 96124, Appointment On Request, (805) 403-7800 or info@sierravalleyyaks.com. www.sierravalleyyaks.com

SIERRAVILLE BARBER SHOP. Main Street. Ron Tucker. 775-846-2200

#### SIERRAVILLE SERVICE & COUNTRY

STORE. 126 S. Lincoln St. 994-3529. Summer hours: Monday-Friday 6am-7pm. Saturday-Sunday 7am-7pm. Winter hours: Monday-Friday 6am-6pm. Saturday-Sunday 8am-6pm



# POSTERS NOW AVAILABLE!

As a thank you for your \$15 donation to the Sierra County Chamber of Commerce you will receive one poster of your choice. With a \$80 donation, you will receive the set of all 9 posters. Each poster is 11x14

Please send us a letter with your donation, which poster you'd prefer if not the whole set, and include your name and mailing address and we'll send you a poster or poster set as a thank you.

Sierra County Chamber of Commerce • PO Box 436 • Sierra City, CA 96125







#### TOM'S SNOWMOBILE & SERVICE.

630 South Lincoln St, Sierraville, 994-3522, Recreational, retail and service. Ski-doo sales, parts, accessories; Fox Racing Shox, suspensions. Making faster smoother. Open August to May; www.shoptomssnowmobile. com, info@tomssnowmobile.com





David Keves



#### **RIVER CANYON**

#### DOWNIEVILLE

**CARRIAGE HOUSE INN,** 110 Commercial *St.*, 289-3573; 10 room boutique multi-sport hotel in historic downtown Downieville. Open all year. Dog friendly. www. downievillecarriagehouse.com. sonya@ downievillecarriagehouse.com. Facebook: Downieville Carriage House.

**DOWNIEVILLE LOFT.** 208 Main St. 415-218-3469

#### **DOWNIEVILLE RIVER INN RESORT.** 121

*River St.* On the Yuba River, just across the Court House Bridge, still within walking distance to the shops and restaurants. A variety of rooms and cottages, some with kitchens. Bed & Breakfast services, a sauna, heated swimming pool, picnic area and BBQ's, WiFi and in-room movies. Grounds large enough for family reunions and large events. Open all year. Dog friendly. 289-3308. www.downievilleriverinn.com. reservations@downievilleriverinn.com. Facebook: Downieville River Inn.

#### **RIVERSIDE MOUNTAN LODGE.**

206 Commercial St. 289-1000. Sonya@ RiversideMtnLodge.com

THE LURE. Reopening in Fall 2023 as The Yuba Hub! 100 Lure Bridge Lane. 16 Cabins and Camping Cabins situated along the North Yuba River. We are an adventure resort where families and friends can strengthen their connection with the outdoors. Whether you love hiking, fishing, mountain biking, four wheeling, rock climbing, dirt bikes or just relaxing along the banks of the beautiful North Yuba River. The Yuba Hub welcomes everyone with a passion for getting outside. Open all year. Dog friendly. 289-3465. www.lureresort. com. hello@lureresort.com Facebook: Lure Resort.

#### A LOCAL BUSINESS? WANT TO BE INCLUDED IN THE VISITORS GUIDE?

#### JOIN THE SIERRA COUNTY CHAMBER OF COMMERCE

Join our community of local business owners and organizations. We work together to promote our county as well as make it the best place it can be to have a business. Sign up, renew or download an application online at www.sierracountychamber.com

For applications contact Sierra County Chamber at 1-800-200-4949 or email info@sierracountychamber.com.

WILLOUGHBY'S ON THE RIVER, 171 River St., Vacation Rental. April-Thanksgiving. willoughbysriver.com. dallasps1@cox.net. 602-253-6562

#### INDIAN VALLEY

#### INDIAN VALLEY OUTPOST RESORT. 4601 Hwy 49, Camptonville. 289-3349. infiniteindianvalley@gmail.com. IVO Resort is a cozy Mom & Pop campground on the North Fork of the Yuba River on Highway 49. We have a 5 star group cabin creekside which sleeps 11 quests. Four RV hook ups. Glamour camping is fun in our fully furnished teepees. We have a Restaurant (open weekends), store & pub. Free outdoor movies on Friday and Saturday nights. Reservations are made online at www. campingyubariver.com.

### SIERRA BUTTES

SIERRA CITY

BUTTES RESORT. 230 Main st. Vacations are expensive, why take a chance? Tastefully appointed cabins, fully equipped with kitchens & unparalleled views of the Yuba River. Best rates in Sierra City. Open all year. www.buttesresort.com; 862-1170

MY SISTERS COTTAGE. 207 Main St. 862-1505. Open June-October. Vacation rental. Renovated motor lodge . WiFi. 4 rooms, queen bed, kitchenette, coffee bar, showers, private garden area. No pets. mysisterscottage.com. mysisterscottage@ vahoo.com

RED MOOSE CAFÉ & INN. 224 Main St. 862-1024. Open 8:00am-2:00pm serving breakfast and lunch. Lodging and rental rooms. Catering available. Seasonal - varies depending on time of year. eb570@gmail. com Facebook: Red Moose Café.

SIERRA CHALET VACATION CABIN. 113 Main St. 862-1193. A year-round A-frame chalet vacation rental where friends and family can gather to enjoy vacation time in Sierra City, CA

SIERRA CITY HOUSE. 126 Butte St. 2 blocks from center of town, this private house on a 1 acre lot has a small brook that runs year-round past a large hardwood deck. 3 Bdr & 1.5 Ba. Sleeps 6 to 8 comfortably with 3 gueen & 2 twin beds. Sounds of the creek in every room. Back yard patio with BBQ. WiFi. Available all year. Dog friendly. sierravacation.com; 707-338-6901

SIERRA PINES RESORT Lodge and Restaurant. 104 Main St. 530-862-1151. 800-682-9848. Open 7 days, May – October and operates as a Bed & Breakfast November

– April. 22 room lodge and fine dining restaurant. Many rooms with river views, some with kitchens and a renovated trailer with waterfall view. Pet friendly. Large meadow with BBQ and firepit. Private river access. Trout pond! www.sierrapinesresort. com. info@sierrapinesresort.com. Facebook: SierraPinesResort.

**SIERRA SKIES RV PARK.** On the river in Sierra City with views of the Sierra Buttes & private access to the river. All sites are full hook-ups. Daily, weekly & monthly rates. 29 units. Year-round storage units. Dog friendly. sierraskiesrvpark.com; 862-1166

YUBA RIVER INN. Located on 25 acres of accessible river frontage, the Yuba River Inn offers well appointed accommodations in 1 and 2 bedroom log cabin units, most with fully equipped kitchens. Relax and enjoy the natural beauty and rushing sounds of the Yuba River from the privacy of your cabin or from our large deck overlooking the river. Enjoy the private river frontage exclusively for our quests. 862-1122 or www.yubariverinn.com for info.

### LAKES BASIN

#### BASSETTS

BASSETTS STATION. 100 Gold Lake Rd. The Motel has three housekeeping units each with private entrances and full functional kitchens. Conveniently located just a short walk or drive to hiking, fishing, birdwatching or any adventure that you would like to take on. BBQ, kitchen units available, TV, patio/balcony/deck, pet friendly, river access. General store, café, gas, diesel and propane. Store open 8:00 AM to 6:00 PM, gas available 24 hours. 862-1297. www. bassettsstation.com. info@bassettsstation. com

#### THE LAKES

**GOLD LAKE LODGE.** 7000 Gold Lake Forest *Highway.* Rustic mountain lodge with 12 cabins located in the heart of the Lakes Basin. Hearty meals included. Open mid-June to mid-September. \$100 to \$200 a night. goldlakelodge.com; 836-2350

PACKER LAKE LODGE. 3901 Packer Lake Lodge Rd. Open Memorial Day weekend through Columbus Day weekend. 862-1221. www.packerlakelodge.com. packerlakelodge@gmail.com.

SALMON LAKE LODGE RESORT. Call for cabin reservations. Rowboat rentals \$40/ day, cash only, at lake no reservations needed. Open late May to mid-Oct. Dog friendly. 852-0874. www.salmonlakelodge. com, salmonlakereservations@gmail.com

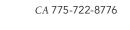
SARDINE LAKE RESORT. A small, familyrun resort, since 1941. On Lower Sardine Lake, at the base of the Sierra Buttes. 9 housekeeping cabins. Restaurant closed Mon & Tues. Cabins generally rent by the week, Sat. – Sat. Mid-May to mid-October Boats, fishing. sardinelakeresort.com; sardine@sccn.net. 862-1196

# SIERRA VALLEY

#### LOYALTON

THE GILDED DRIFTER INN. 820 Main St., A quiet place in a beautiful place. The Gilded Drifter is a 120 year old building lovingly restored for vacationers in 2017. The hotel offers 6 guest rooms including private and group suites with options for private and shared bath starting at \$65/night. All guests share a full kitchen, library/dining room and the summerhouse and gardens. Open all year. 428-5015. www.gildeddrifterinn.com. gildeddrifter@gmail.com

GOLDEN WEST. 711 Main S. 993-4467



#### SIERRAVILLE

**CONSTELLATION CREEK.** 622 Old Truckee Road, Sierraville, CA. Newly renovated creekside cabins in the heart of the Sierras. Open Year Round. Check in, switch off, tune into the sound of the babbling creek and look up at Mother Nature. Visit www. constellationcreek.com or call 323-767-4877 to plan your stay. hello@constellationcreek. com

#### SIERRA HOT SPRINGS/GLOBE HOTEL.

A non-profit retreat & workshop center at the cusp of Sierra Valley. Here, it is of tranquility. Offering day use, historic overnight accommodations, camping, Open year round. info@sierrahotsprings.



FOR MORE INFORMATION ABOUT EVENTS, WHERE TO PLAY & STAY OR TO LIVE & WORK IN SIERRA COUNTY, SEE WWW.SIERRACOUNTYCHAMBER.COM

impossible to resist the overwhelming sense massage & spa treatments & organic meals. org, www.sierrahotsprings.org; 994-3773







### PHOTO CREDITS

This visitors guide, chamber website and photos by many incredible photographers

Guide or on our website, prints are available

Mary Davey's photographs can be customized for your logos, cards, and fine art. Framed art available for sale at the Yuba on the facebook page "As the Yuba Flows"

#### DOWNIEVILLE COMMUNITY HALL RENTAL

Space available for your special events needs. Meetings, dances, parties, weddings, etc. Table and chairs included in the rental; kitchen area usage is an extra charge. For further information and rental availability, contact Mindy Strine at 530-955-5710. downievillecommunityhall@gmail.com

#### **SIERRA CITY COMMUNITY HALL** RENTAL

The Sierra City Community Hall is a log cabin style building built in the 40s by local residents. It has a full kitchen, a stage, movie screen and three bathrooms. The Community Hall seats 120 people for dinners with tables and chairs available. The hall's rustic style provides a warm environment for weddings, parties, dances and business meetings. If interested in renting the building, please call Mary Jungi at 530-862-1580

#### CONSTRUCTION

BUCK'S APPLIANCE, PARTS & SERVICE. 993-4265, cell 249-0191

JAQUEZ CUSTOM CRAFT. RUDY JAQUEZ. 993-1336

RANGE OF LIGHT CONSTRUCTION. BOB **& PAM MACEY.** P.O. Box 23, Loyalton, CA 96118, 993-4337, bobmacey@yahoo.com

DAWSON WOOD INTERIORS. Sierraville, CA 96126, 563-8029, md@ dawsonwoodinteriors.com

MCCORMACK CONSTRUCTION. **BRENDAN MCCORMICK.** Sierraville, CA 96126, 994-3812, mccormackgreen@gmail. com

SCOTT R. BURR CONSTRUCTION. P.O. Box 321. Downieville 95936. 289-3301. burrconstruction@yahoo.com. Building and re-model Contractor.

#### **EVENT RENTALS**

**CITY OF LOYALTON AUDITORIUM, 603** School St. Loyalton, CA 530-993-6750

**DOWNIEVILLE COMMUNITY HALL. 322** Main St., Downieville Rental for events & parties. downievillecommunityhall@gmail. com 955-5710

HARVEY RANCH. 6780 Harvey Ranch Rd. By appointment. 916-217-8220. www. harveyranch.com. harveyranchcalpine@ gmail.com. Working ranch venue for all occasions

SIERRA CITY COMMUNITY HALL. Rental. Open all year. Reserve your event online at sierracitycommunityhall.com or call 862-1580

SIERRA VALLEY EVENT CENTER. Contact City of Loyalton. 993-6750

SIERRA VALLEY GRANGE HALL. PAM OLIVIERI/RICH MOORE, 92202 Highway 70. Vinton, CA 96135, (831) 345-9840, fax 993-1181, svqcbpoetry@yahoo.com

SIERRAVILLE SCHOOL & COMMUNITY **CENTER,** Rental Facility for Parties & Events, 103 Lincoln St., Sierraville. Miriam Dines 289-3201

#### **FINANCE**

ATM Available - Main Street. Loyalton (next to Leonard's Market) and Sierra Country Store in Sierra City.

LINDA BEESON INCOME TAX & BOOKKEEPING SERVICES. 272-3239. lbeesonrust@yahoo.com

WELLS FARGO BANK. ATM Only located next to Sierra Hardware on Main Street. Downieville

PLUMAS BANK. Truckee 96161 Portola 96122. 832-4405. Fax: 832-0621

#### GAS

BASSETTS STATION. 100 Gold Lake Rd. A historic business located at the gateway to the Lakes Basin Recreational Area, providing a general store, gas & propane. Store open 8:00 AM to 6:00 PM, gas available 24 hours. bassettsstation.com; 862-1297

#### SIERRAVILLE SERVICE STATION &

COUNTRY STORE, 126 S Lincoln St Sierraville, 994-3529. Summer hours: Monday-Friday 6am-7pm. Saturday-Sunday 7am-7pm. Winter hours: Monday-Friday 6am-6pm. Saturday-Sunday 7am-7pm. Open all Year.

#### WHITE'S SIERRA STATION.

508 Main St., Lovalton, 993-1212, www. whitessierrastation.com Gas pumps open 24/7, Auto repair; tire sales

#### **INSURANCE**

FLANIGAN-LEAVITT INSURANCE **AGENCY.** 400 Main St. Quincy. 283-1112. Established in1883. Independent insurance agency offering all lines of insurance, personal or commercial products and services. Additional locations in Susanville and Reno, NV. www.flaniganleavitt.com. mike-flanigan@leavitt.com.

LSI INSURANCE, 411 Second St, Loyalton, 832-4477, Fax: 429-4018

#### LEGAL

SANDRA GROVEN, DISTRICT ATTORNEY. Sierra County, 289-3269

C. INGRID LARSON, ATTORNEY AT LAW. PO Box 564. Downieville CA 95936. 289-3654. cingridlarson@gmail.com

#### **MEDICAL & DENTAL**

EASTERN PLUMAS HEALTH CARE. 703 Main St. Loyalton, CA. Clinic- 993-1231, Skilled Nursing- 993-1225

JASON BALDWIN, D.D.S., 703 Main St., Loyalton, 993-4728

JON PEEK, DVM. Veterinarian, Ret. 524-9911

#### SIERRA FRONTIER MEDICAL **RESOURCES**, SFMR helps fund and

support primary, urgent, and emergency medical care for residents and visitors in western Sierra County. You can help maintain these vital services by making a tax-deductible donation to our 501(c)(3) non-profit corporation. Please send your contributions to P.O. Box 393, Downieville, CA 95936 www.sierrafrontier.org

WESTERN SIERRA DENTAL CLINIC. 17 Front St., Downieville, 289-3199

WESTERN SIERRA MEDICAL CLINIC. 209 Nevada St., Downieville. Open Monday-Thursday 8am-5pm. On call after hours. Comprehensive medical and dental services with a focus on Wellness Care and Chronic Disease Management. Medical - 289-3298; Dental - 289-3199; wsmcmed.org

#### **MISCELLANEOUS**

SIERRA COUNTY LAND TRUST. Goal: preserve environmental & recreational assets & important open space areas for public use. Funded by grants & private donations. Focus on the Sierra Buttes and the Lakes Basin. The Land Trust owns 1525 acres of land for public use including Young America Lake, Volcano Lake, frontage on Upper and Lower Sardine Lakes, parts of Packer Saddle and the Lookout trail to the Sierra Buttes, the start of the Downieville Downhill trail and a large expanse of the face of the Buttes. sierracountylandtrust.org; 990-8043

SIERRA VALLEY SR. APARTMENTS. 100 Hill St., Loyalton. (530) 993-4307, fax 993-4308

#### SIERRA VALLEY YAKS. Familyowned ranch in Sierra Valley. We offer

domesticated yak meat and fiber, and produce a high-quality grass-fed product in a sustainable and responsible manner. P.O. Box 300, Calpine, CA 96124, (805) 403-7800

info@sierravalleyyaks.com. www.sierravalleyyaks.com

TOP STORY HOUSE KEEPING, Yard Maintenance & Window Service, 775-722-8776

#### NEWS

SIERRA BOOSTER, SIERRA COUNTY'S PICTORIAL NEWSPAPER. PO Box 8. Lovalton, 96118, 993-4379; fax 844-272-8583; jbuck@psln.com; sierrabooster.com MOUNTAIN MESSENGER. 313 Main St., P.O. Drawer A. Downieville, 289-3262 info@themountainmessenger.org

#### **REAL ESTATE & NOTARY**

#### Rebecca Mooers. Remax Gold.

Specializing in Downieville, Sierra City and Nevada County properties. 224 Main St. Sierra City, 277-6885, www.rebeccamooers. com, rebecca.mooers6@gmail.com, Facebook: RebeccaMooers, Realtor Re/Max Gold

**ANOTARYNOW.COM.** All Notary services including mobile services and office appointments to avoid travel fees. 20

years experience. Copy – scan – General Administrative services, too. On call mobile notary services. Monday-Sunday including holidays. Office hours by appointment Bonded & insured. (Sierra, Plumas, East Placer, Nevada & Lassen County). Call or text for quickest response. 320-0764.

**CENTURY 21 TAHOE NORTH REALTORS** AMBER DONNELLY. P.O. Box 271, Loyalton, CA 96118, 410-9397, amberjdonnelly@yahoo. com

DICKSON REALTY. Bonnie Jessee, 411 2nd St. Loyalton, CA 530-412-3984 bjessee@ dicksonrealty.com

MARLENE BOGGS, CALIFORNIA OUTDOOR PROPERTIES. 412-2897, marleneboggs@gmail.com CaliforniaOutdoorProperties.com LandLeader.com

**RE/MAX SUCCESS.** Renee Vasnaik. 221B Main St. Sierra City. 805-471-4254. Located in the historic Masonic Building. Serving clients in the greater Sierra City area, Downieville and Greene Acres, representing both buyers and sellers. Member of the Plumas Association of Realtors, CAR & NAR. Licensed Real Estate Broker. Open Year Round by Appointment. www.rvasnaik remax.com. rvasnaik@remax.net.

#### SENIOR SERVICES

**GOLDEN RAYS TRANSPORATION.** Downieville. 798-8555

LOYALTON SENIOR CENTER. 301 First St., Loyalton. Lunch Mon-Fri at Noon. Open all year. Reservations 993-4770

WESTERN SIERRA COUNTY SENIOR **CENTER.** Downieville. Lunch & commodities. Open all year. 289-3250

#### **STORAGE**

**SIERRA SKIES STORAGE.** Sierra City. Storage units. Open all year. sierraskiesrvpark.com; 862-1166

#### **UTILITIES & WATER**

DOWNIEVILLE PUBLIC UTILITY DISTRICT. P.O. Box 444, Downieville. 289-2774 OR 289-3370

LIBERTY UTILITIES. 701 National Ave., Tahoe Vista, CA 96148, 800-782-2506. PG&E. Gas & electric svs. www.pge.com.

PLUMAS-SIERRA RURAL **ELECTRIC COOPERATIVE & TELECOMMUNICATIONS.** 73233 State Route 70, Portola, CA 96122. 832-4261. Plumas-Sierra REC & its subsidiary provide Electricity, Internet and Broadband services with a high level of reliability for fair and reasonable costs. Office hours: Monday-Friday 8am-5pm. Open all year. www.psrec.

R.R. LEWIS WATER COMPANY. 855-RR-LEWIS.



coop.



SIERRA CITY WATERWORKS, INC. Water serving company. Open all year. 273-6447.

### WORKFORCE

ALLIANCE FOR WORKFORCE DEVELOPMENT. 305 S. Lincoln St., Sierraville, CA 96126, 994-3349, www.aworkforce.org



# SIERRA FRONTIER **MEDICAL RESOURCES, INC.**

Supporting primary, urgent, and emergency medical services for residents and visitors in western Sierra County since 2014.



SFMR is a 501(c)(3) non-profit corporation. Contributions are tax-deductible.

PLEASE SEND DONATIONS TO: P.O. Box 393 Downieville, CA 95936 www. sierrafrontier.org



# Welcome to Sierra County California!

Familiarizing yourself with some of the unique Public Health & Medical Emergency information in our rural environment will maximize your safety and enjoyment while skiing, camping, hiking, biking, relaxing and playing in the Sierras.

As remote and sparsely populated as Sierra County is, we have a great volunteer base. Volunteer Fire Departments are located in Alleghany, Pike, Downieville, Sierra City, Sattley, Sierra Brooks, Calpine, Sierraville & Loyalton. Fire departments have ongoing training for firefighters and EMTs to keep current on their skills & certifications. At the sound of the siren, personnel leave their regular jobs and show up, seemingly out of nowhere, to take care of you. So while vacationing or visiting the area, play safe, but if faced with an emergency, rest assured, help is right around the bend. Use caution while navigating our narrow curvy scenic highways. Remember when you see those emergency lights coming, get as far off the path as safely possible.



Personal Preparedness goes a long way in avoiding meeting our trusty search and rescue



volunteers. Let somebody know where you are going and when you expect to

return. Do not count on your cell phone working. Carry basic first aid supplies, any required prescription meds, flashlight, jacket, blankets, bug repellent, sun-screen, snacks and water. Do not count on your GPS device working or being entirely accurate. NOTE: Local stores will not be open in the evening.

A few common hazards to be on the alert for are mountain lions, rapidly changing weather extremes, bears, rattle snakes, aggressive ground wasps, wild land fires, ticks



and mosquitoes which can carry disease.

Should you need advanced medical attention while in Sierra County there is a high likelihood you will be transported by air. Many have discovered after receiving air transport, this service is not always covered by regular insurance. Costs start at \$20,000.00 per trip. Purchasing membership with a medical transport company in advance is a prudent option. For an annual fee averaging \$45- \$85 you can have peace of mind for you and your household.



AirMedCareNetwork (Reach for life & Calstar) 1-800-793-0010 http://www.airmedcarenetwork.com/ Enloe Flight Care 530-332-6774 http://www.enloe.org/ Care Flight 775-858-5700

https://www.remsahealth.com/membership/

When swimming, fishing, or engaging in water sports, being a strong swimmer is not a good rationale for not wearing a life jacket. Besides buoyancy, a life jacket has additional safety purposes to consider. A life jacket will help protect a person against 🤝 hypothermia, an important

threat when a rescue might be slow in coming. Most life jackets are brightly colored assisting in rescue efforts. They can also absorb some of the impact of a fall and minimize injuries. Seeing adults wear a life jacket sets a positive example for children.

911 calls made from cell phones are often routed to larger dispatch centers then transferred back locally. This can cause a delay in getting assistance. Specify you are in Sierra County.

In order to expedite the handling of an emergency call from your cellular phone you can program the direct dial number for Sheriff's Office Dispatch into your phone and use it instead of 911 while in Sierra County.



The Senior Center located in Loyalton is a public Cooling Off Center during the summer and offers a place to warm-up in the winter.



302 1st Street Loyalton CA 96118 530-993-4770

> Local Post Offices & Community Bulletin Boards are information sharing hubs. Post Offices are located on Main Street in the following towns; Loyalton, Sierraville, Calpine, Sierra City, Downieville, Alleghany,

North San Juan (serves Pike). Examples of information commonly posted:

- Road Closures & Traffic Controls
- Wild Fire Status Information
- **Community Events**
- Health Warnings

Should you require advanced medical attention while in Sierra County you will likely be transported to one of the following facilities:

UC Davis Medical Center, Sacramento CA Enloe Medical Center, Chico CA Sierra Nevada Memorial Hospital, Grass Valley CA Renown Regional Medical Center, Reno NV Sutter Roseville Medical Center, Roseville CA Eastern Plumas District Hospital, Portola CA Tahoe Forest Hospital, Truckee CA



Very little radio signal is available on the mountainous West Side of the County. Some station options on the East Side are:

> Reno: 98.1FM 104.5FM 88.7FM 780AM 1270AM 1340AM (Spanish) Susanville: 92.3FM 93.3FM 1240AM

Truckee: 101.5FM

This document was created through a collaboration involving Downieville Volunteer Fire & Ambulance, Eastern Plumas Healthcare & Ambulance, Western Sierra Medical Clinic, Sierra County Sheriffs Office & Office of Emergency Services, Child Care Council and others through their participation in the Sierra County Health Care Coalition. Contact LeTina Vanetti, Public Health Educator/Emergency Preparedness Coordinator 530-993-6737 Ivanetti@sierracounty.ca.gov

**DO NOT RELY ON GPS** or online map directions when traveling in Sierra County. Refer to the map in the center of this publication.





#### Some Local Health & Medical **Providers serving Sierra County:**



NO pharmacies are located in Sierra County. Closest is Portola Village Pharmacy 530-832-4218

Eastern Plumas Health Care 700 Third Loyalton CA 96118 530-993-1231

Sierra County Public Health 202 Front St Loyalton CA 96118 530-993-6701 NOT Primary Care -Family Planning & Immunizations

Western Sierra Medical Clinic & Dental 209 Nevada St Downieville CA 95936 530-289-3298

Some limited emergency & pharmacy abilities.

Dr. Jason Baldwin DDS 703 Main St Loyalton CA 96118 530-993-4728

Sierra Family Medical Clinic 15301 Tyler Foote Road Nevada City 95959 530-292-3478

NO Gas or Diesel available in Sierra City or Downieville.

Gas available in Sierraville, Bassetts and Loyalton.



Veterinarians serving Sierra County

Dr. Dennis Spence is in Downieville at the Sierra Hardware parking lot most Tuesdays. 530-273-5331

Plumas Vet Service, Beckwourth CA 530-832-4485

Large Animal Vet Services Chilcoot 530-993-1400





# wine in the woods Taste a variety of wines & delicious food in a spectacular garden setting to benefit Sierra City Volunteer Fire Department




Live Mysic Tickets \$30 in advance or \$35 at the door. Ages 21+ only

# Saturday, Sept. 30 ~ 3:00-6:00 pm Sorracco's Gardens 203 Main Street, Sierra City (530) 862-1151 for tickets & info



# 22nd annual OKTOBERFEST




In Downtown Sierra City, California **OCTOBER 7th, 2023** 


# Saturday 10am to 4pm

Food, Fun, Music Vendors









shardware@att.net sierrahardwarestore.com

arestore.com WSSI is

508 Main St. Loyalton, CA 96118 • PH 530 993-1212 FAX 993-1821 WSSI is a We Care/We Card Vendor 530-862-1130 Spirits ron@sorraccos.com Micro Brews



SABRINA SMITH 308 MAIN STREET DOWNIEVILLE, CA 95936 EMAIL:SABISMITH@HOTMAIL.COM PHONE: (916) 730-2070

Aly Sisters Cottage

Amanda Sedano Owner A Unique Boutique Motel

mysisterscottage.com 207 Main Street (530) 862 -1505 Sierra City, CA 96125

. .






### Yuba River 9mm

- Housekeeping Cabins
- River Frontage

Highway 49 / P.O. Box 236 Sierra City, CA 96125 (530) 862-1122

Rick & Mike Hertzberg Proprietors



#### Jennifer Malone Chief Executive Officer Western Sierra jenniferm@wsmcmed.org Medical Clinic IOUNTAIN LODG Better Health Togethe **D**<sup>Q</sup>WNIEVILLE. CA 1949 844 Old Tunnel Road Sonya Ziegler Meline Hotel Manager Grass Valley, CA 95945 (530) 289-1000 (619) 379-1088 0 4 Phone (530) 273-3813 Fax (530) 273-4573 sonya@riversidemtnlodge.com www.wsmcmed.org www.riversidemtnlodge.com Leavitt Group Willoughby's on the River Mike Flanigan Flanigan-Leavitt Insurance Quincy, Susanville, Reno Co-Owner 530.283.1112 ext.1185 mike-flanigan@leavitt.com 171 River Street (602) 253-6562 - Dallas Porter-Stowe 866.781.3110 fax 400 W. Main Street Downieville, CA 95936 dallasps1@cox.net CA License OE05639 www.willoughbysriver.com NV License 17793 www.flaniganleavitt.com DICKSON REALTY THOMAS HUNT EXTRAORDINARY EXPERIENCE POST OFFICE BOX 216 Lil Schaller Broker-Manager SIERRA CITY, CA 96125 11836 Donner Pass Road, Truckee, CA 96161 O. 530.550.5007 F. 530.587.8064 TF. 800.541.4440 (530) 862-1196 · sardine@sccn.net · sardinelakeresort.com DicksonTruckee.com | lschaller@dicksonrealty.com | BRE#00806684 SIERRA CITY CALIFORNIA Salmon Lake Lodge Rowboat rentals \$40/day cash only, no rsvn needed

Cabin reservations: 530-852-0874 www.salmonlake.net





Buttes Resort Cabins and rooms on he North fork of the Yuba river 530-862-1170

Quincy, CA 95971

Buttesresort.com

#### **DOWNIEVILLE LIONS CLUB**



A volunteer community service organization promoting the welfare of organizations and members of our communities.

PO Box 24 Downieville, CA 95936




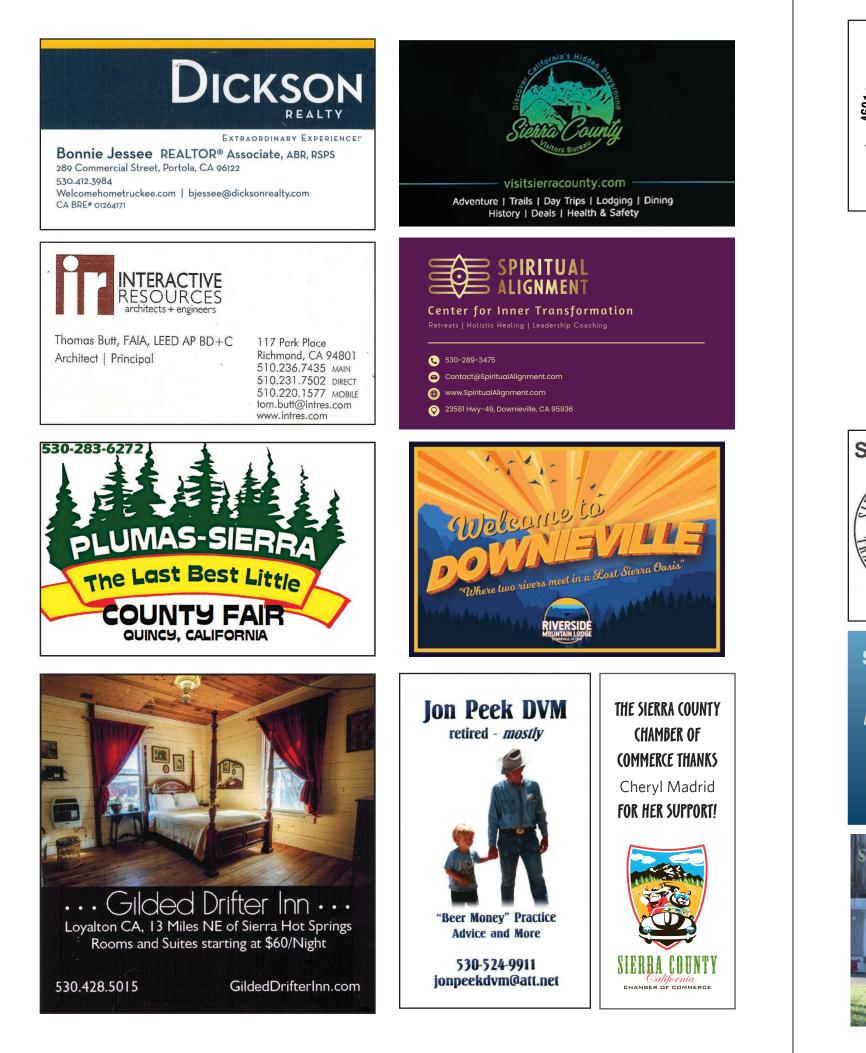
Hot Springs, Lodging, Camping Massage & Spa Treatments & More


530.994.3773 www.sierrahotsprings.org



SCIG **PO BOX 234** SIERRA CITY, CA 96125







Sierraville Service & Country Store 126 S Lincoln St. Sierraville, CA 96126

# SIERRA COUNTY LODGING REFERENCE GUIDE

1-800-200-4949 OR WWW.SIERRACOUNTYCHAMBER.COM

L = LODGE BB = BED & BREAKFAST R = RESORT VH = VACATION HOME H = HOTEL/INN RV = RV CAMPING TC = TENT CABINS M = MOTEL C = CABIN

Type Or Lunt \* or Lunis for Ount Kritchen Ty Pers Or Frienden Best of Best aurant Person Laundy Facility Person Pe

lley N	Carriage House Inn	530-289-3573 800-296-2289	н	8	•	•	•		•		•		•	•		•			Downieville
	Downieville River Inn & Resort	530-289-3308	R/C	13	•	-	•		-		•			-	•	•			Downieville
:AN Idian	Indian Valley Outpost Resort	530-289-3349	R	9	-	-	•	•		-	•	•				•			Indian Valley
C d	Riverside Mountain Lodge	530-289-1000	н	11	•	-	•	•	-		•		-	-		•		•	Downieville
<b>RIVE</b> nievill	The Lure (Yuba Hub in Fall 2023)	530-289-3465	R	16	-		•	•			•			•		•	•	•	E of Downieville
R invo	Willoughby's on the River	602-253-6562	VH	3	•	-			-	•				•		•	•		Downieville
ŏ																			

City ES	Buttes Resort	530-862-1170 800-991-1170	R	11	•	•		•	•				•	•	•		Sierra City
-	Sierra Chalet Vacation Cabin	530-862-1193	с	1	•	•	•	•	•	•	•		•	ŀ	•		Sierra City
BUI Sierra	Sierra Pines Resort	530-862-1151	R	22	•	•	-	-	-			-	•	•			Sierra City
/ille,	My Sisters Cottage	530-862-1505	м/vн	4	•				•				•	•			Sierra City
<b>SIERRA</b> oganville	Red Moose Inn & Cafe	530-862-1024	н	2	-	•	-		-		-	-		•	-		Sierra City
Lo N	Sierra City House	707-338-6901	VH	3	•	•	-		-		•		•	ŀ	•		Sierra City
	Sierra Skies RV Park	530-862-1166	RV	29			-			-			•	•		-	Sierra City
	Yuba River Inn	530-862-1122	С	10		•					•		•		-	•	Sierra City

	assetts Station	530-862-1297	М	3	•	•	•			•		•		•	•	•	Bassetts
	iold Lake Lodge	530-836-2350	L/C	10					•	•	•	•		•			Gold Lake
ss ett S	almon Lake Lodge	530-852-0874	C/TC	14	•		•	•				•	•		•		Salmon Lake
LL S	ardine Lake Resort	530-862-1196	R/C	9	-		•			•		•	•	•			Sardine Lake

ile ⊣	Constellation Creek	530-994-1033	С	7	•		•			•		•		•		Sierraville
<b>LLL</b>	Gilded Drifter Bed & Breakfast	916-832-0055	н	6	•		•	-	-					•		Loyalton
V A Sie	Golden West	530-993-4467	н	12		-	•		-	•				-	•	Loyalton
to Y	Sierra Hot Springs & Globe Hotel	530-994-3773	BB	19	•				-	•	-	-	-	•	•	Sierraville

Check AirBnB and VRBO (Vacation Rentals by Owner) for additional lodging options.

	K LOCAL RANGER STATION FOR ITIONAL TRAIL INFORMATION.	TOP ELEVATION	DISTANCE, PD. TRIPCE,	* COUNTRY SK	SNOWMOBILING	GROOMED TRAIN	HIKING	BIKING	EQUINE	1 <sub>HO</sub>	EASH	MODERATE	DIFE
	Henness Pass Road	4900	varies							•	•	•	
RIDGE	Lafayette Ridge Bike Trail	5700	30 mi					•					
RIC	Lafayette Ridge OHV Trail		5 mi							-	•	•	
	Brandy City Pond Trail	3600	2 mi					•					
	Chimney Rock Trail	6800	8 mi					•	•			•	
	Devil's Postpile Trail	6000	0.2 mi										
z	Empire Creek Trail	6800	5 mi					•	•				1
RIVER CANYON	Fiddle Creek Ridge Trail	4000	8 mi					•		-		-	
AN	First Divide	3400	4 mi					•		-		•	
Ũ	Halls Ranch Trail	4400	11 mi					•					
Ĕ.	Lavezzola Creek	5400	7 mi					•	•	-		•	1
RIV	North Yuba Trail	3000	15 mi					•				-	
	Poker Flat OHV Trail		6 mi										1
	Red Oak Canyon OHV Trail		10 mi								•	•	-
	Second and Third Divide Trails	4400	7 mi					•	-	-		-	I
	Haypress Creek Trail	5800	6 mi				-					•	
BUTTES	PCT North to Loves Falls	5000	4 mi						-				
٤Ę	PCT/Wild Plum Loop Trail	4800	2.5 mi										
n M	Sierra Buttes Lookout via PCT	8600	5 mi										
r in	Chapman Creek Trail	6400	3 mi				-	-			-		
PASS	Haskell Peak Trail	8100	3 mi	_			-	-	-		-		
	Lunch Creek — Yuba Pass Ski Trail	6700	9 mi		_								
	Yuba Pass area	6700	100 mi	-		-	_	_	_	_	-	•	
	Big Boulder Butcher Ranch Trail	6200 4300	3 mi 8 mi				•			•			
		4300					-	-	-				
	Deer Lake OHV Trail	7100	6 mi							-			
	Deer Lake Trail Gold Lake Road	7100	5 mi	_		_	-		-		_	_	
			17 mi	•	-	•					-	•	
SIN	Gold Valley OHV Trails	6000	15.6 mi				-		_	-		-	
	Lakes Basin Ridge Trail	6800	24 mi				•		•			•	
LAKES BA	Packer Lake Trail	6400	11 mi		-	-	-	-	_	_			
Щ	Pauley Creek Trail	4400	7 mi					•	•	•	_		
P	Sand Pond Interpretive Trail	6000	0.8 mi						_		-		
	Sardine Lakes Overlook	7100	6.4 mi				-		-				
	Buttes Lookout via Tamarack Lakes	8600	7 mi				-		•	_			
	Summit Lake OHV Trails		5 mi				_	_	_	•			
	Tamarack Lakes Trail	7000	8.4 mi				-	•	-		_		
	Upper Salmon Lake Trail	7100	4 mi	_	_	_	•		•		-	_	
	Upper Sardine Lake	6000	7 mi	•		•					•	•	
	Badenaugh Trail	8800	4 mi				•	•	•				
	Bald Ridge Loop	6400	18 mi	•	-								
	Bear Valley Loop OHV Trail	6600	18 mi							-			
$\succ$	Cottonwood Creek Botanical Trail	5800	0.5 mi				-				•		
SIERRA VALLEY	Little Truckee Summit OHV Trails		90 mi							-	-	-	
M	Little Truckee Summit Winter Trails		110 mi	-	-	-				-		•	
A \	Mt. Lola Trail	9200	19 mi				-	-	-	-			
RR	Overlook Trail	6100	1 mi				-				-	•	
SIE	Pass Creek Loop	6800	12 mi	-	-	-							
	Treasure Mountain Loop	7800	25 mi	-	-	-							
	Wheeler Loop	6400	5 mi	-							-		
	William Creek/Gold Lake Trail		17 mi	-	-	-				-			
	Woodcamp Creek Interpretive Trail	6200	1 mi										

# **SIERRA COUNTY TRAIL GUIDE**









#### PO BOX 436 SIERRA CITY, CA 96125

# 1-800-200-4949

### WWW.SIERRACOUNTYCHAMBER.COM

#### Sierra County Sheriff's office, Downieville: 289-3700 Call 911 for all emergencies.

As remote and sparsely populated as Sierra County is, we have a great Volunteer base. Volunteer Fire Departments are located in Alleghany, Pike, Downieville, Sierra City, Sattley, Calpine, Sierraville & Loyalton. Many of the towns also have active Fire Auxiliaries which are constantly putting on functions to support the Fire Departments.

Fire departments have ongoing training for the firefighters, and the EMT's have

continuous training to keep current on their skills & certifications. Even part-time residents can join the fire department, stop by the local firehouse.

At the sound of the siren, fire personnel including EMT's and First Responders show up, seemingly out of nowhere to take care of you.

So while vacationing or visiting the area, play